




Wetlands Inventory 1994 - 1995

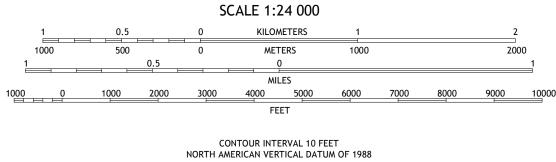
Produced by the United States Geological Survey

Boundaries...

Wetlands...

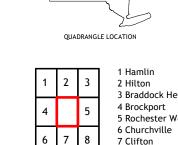


Grid Zone Designati 18T



This map was produced to conform with the National Geospatial Program US Topo Product Standard, 2011.

A metadata file associated with this product is draft version 0.6.18



ADJOINING QUADRANGLES

NEW YORK

Secondary Hwy

Interstate Route

Ramp

Local Connector ——

State Route

Local Road

4WD

US Route