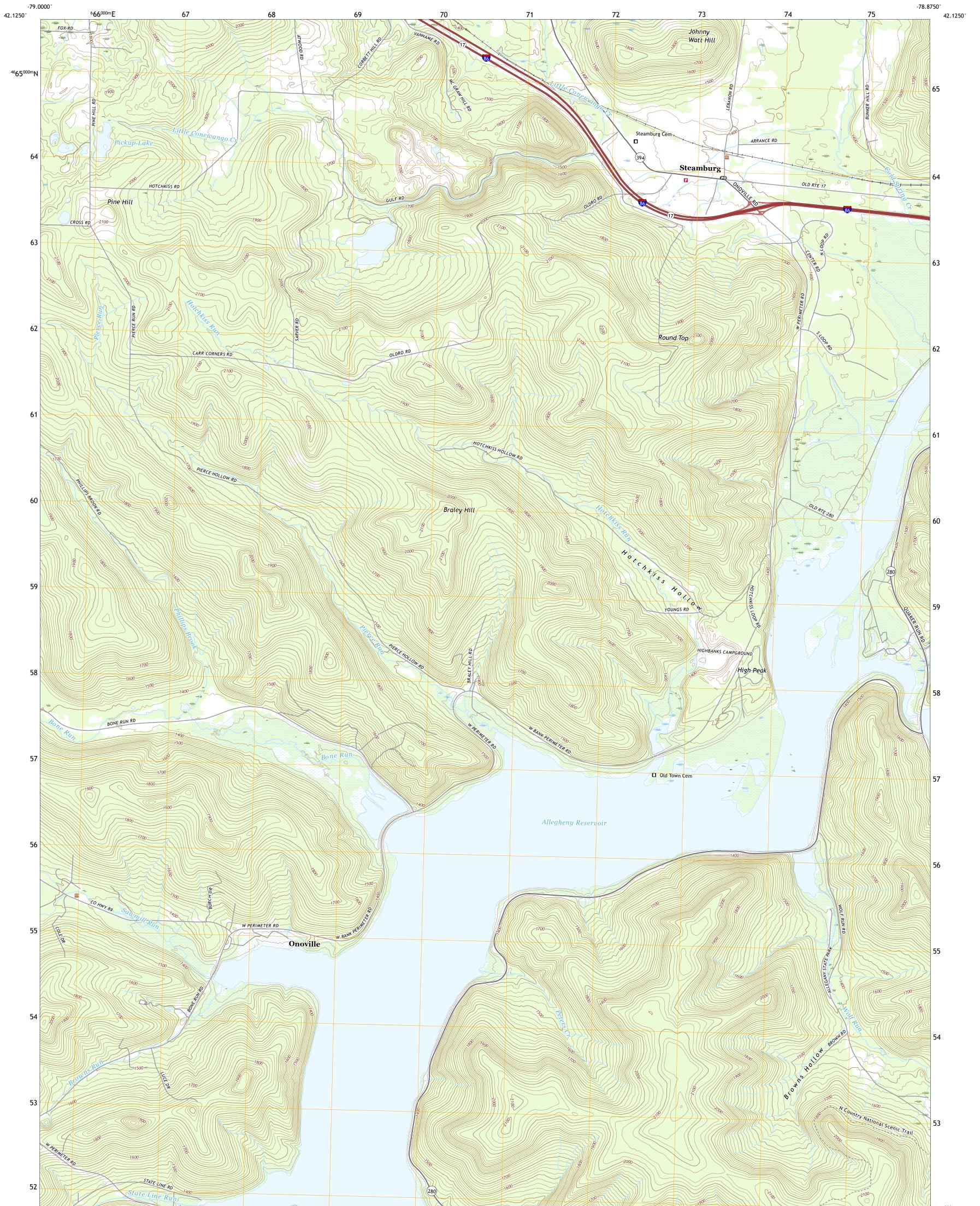



U.S. DEPARTMENT OF THE INTERIOR U.S. GEOLOGICAL SURVEY



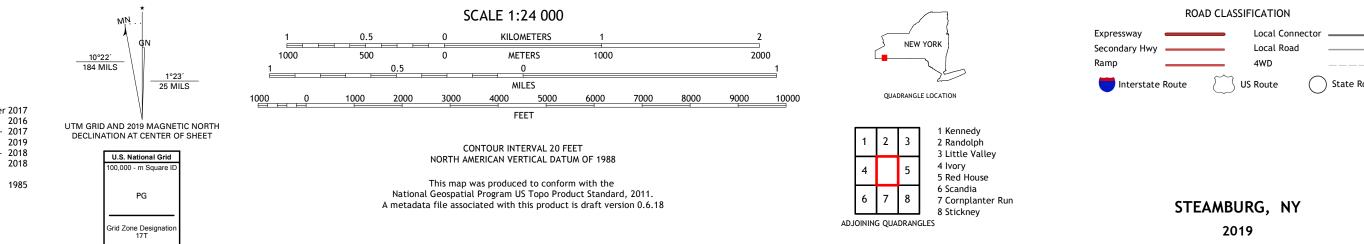
STEAMBURG QUADRANGLE NEW YORK - CATTARAUGUS COUNTY 7.5-MINUTE SERIES





Produced by the United States Geological Survey North American Datum of 1983 (NAD83) World Geodetic System of 1984 (WGS84). Projection and 1 000-meter grid:Universal Transverse Mercator, Zone 17T This map is not a legal document. Boundaries may be generalized for this map scale. Private lands within government reservations may not be shown. Obtain permission before entering private lands.

.....NAIP, October 2017 - December 2017 U.S. Census Bureau, 2016GNIS, 1980 - 2017National Hydrography Dataset, 2002 - 2019National Elevation Dataset, 2010 - 2018Multiple sources; see metadata file 2017 - 2018 Imagery.... Roads..... Names..... Hydrography..... Contours.... Boundaries... ..FWS National Wetlands Inventory 1977 - 1985 Wetlands...



NSN. 7 6 4 3 0 1 6 3 8 7 2 2 0 NGA REF NO. US GS X 2 4 K 4 3 0 3 5

State Route