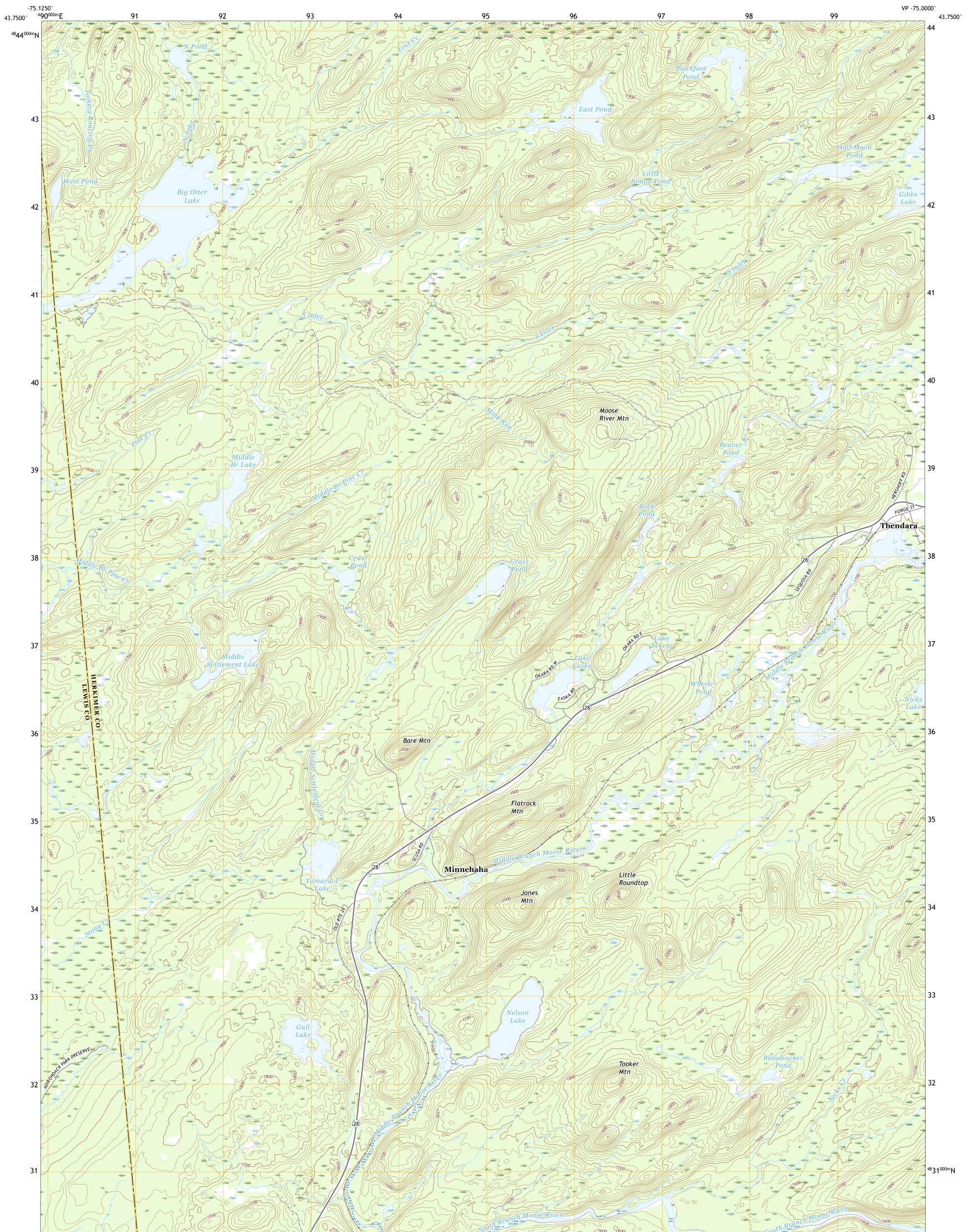
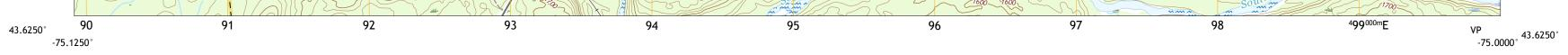


U.S. DEPARTMENT OF THE INTERIOR U.S. GEOLOGICAL SURVEY



THENDARA QUADRANGLE NEW YORK 7.5-MINUTE SERIES





Produced by the United States Geological Survey North American Datum of 1983 (NAD83) World Geodetic System of 1984 (WGS84). Projection and 1 000-meter grid:Universal Transverse Mercator, Zone 18T This map is not a legal document. Boundaries may be generalized for this map scale. Private lands within government reservations may not be shown. Obtain permission before entering private lands.

 Imagery......NAIP, September 2017 - December 2017

 Roads.......U.S.
 Census
 Bureau,
 2016

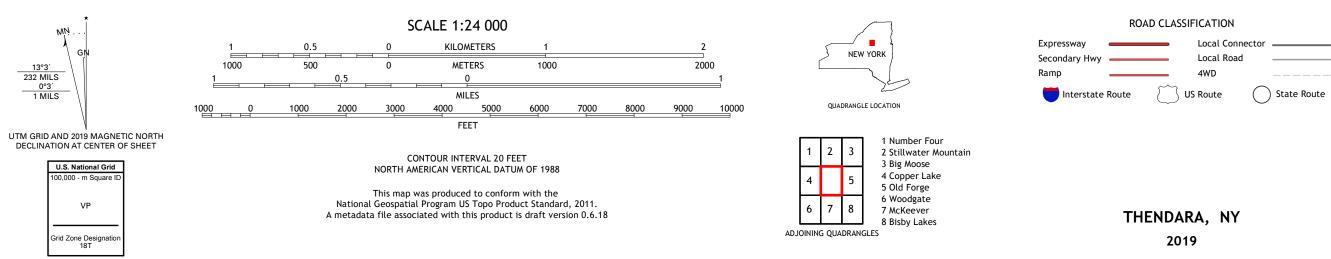
 Names.......GNIS,
 1980 - 2015
 DEG

 Hydrography......National
 Hydrography
 Dataset,
 2004 - 2019

 Contours.....National
 Elevation
 Dataset,
 2017

 Boundaries......Multiple
 sources;
 see
 metadata
 file
 2017 - 2018

 Wetlands......FWS
 National
 Wetlands
 Inventory
 2009



NSN. 7 6 4 3 0 1 6 3 8 7 2 4 4 NGA REF NO. US GSX24 K 7 6 6 6 0