

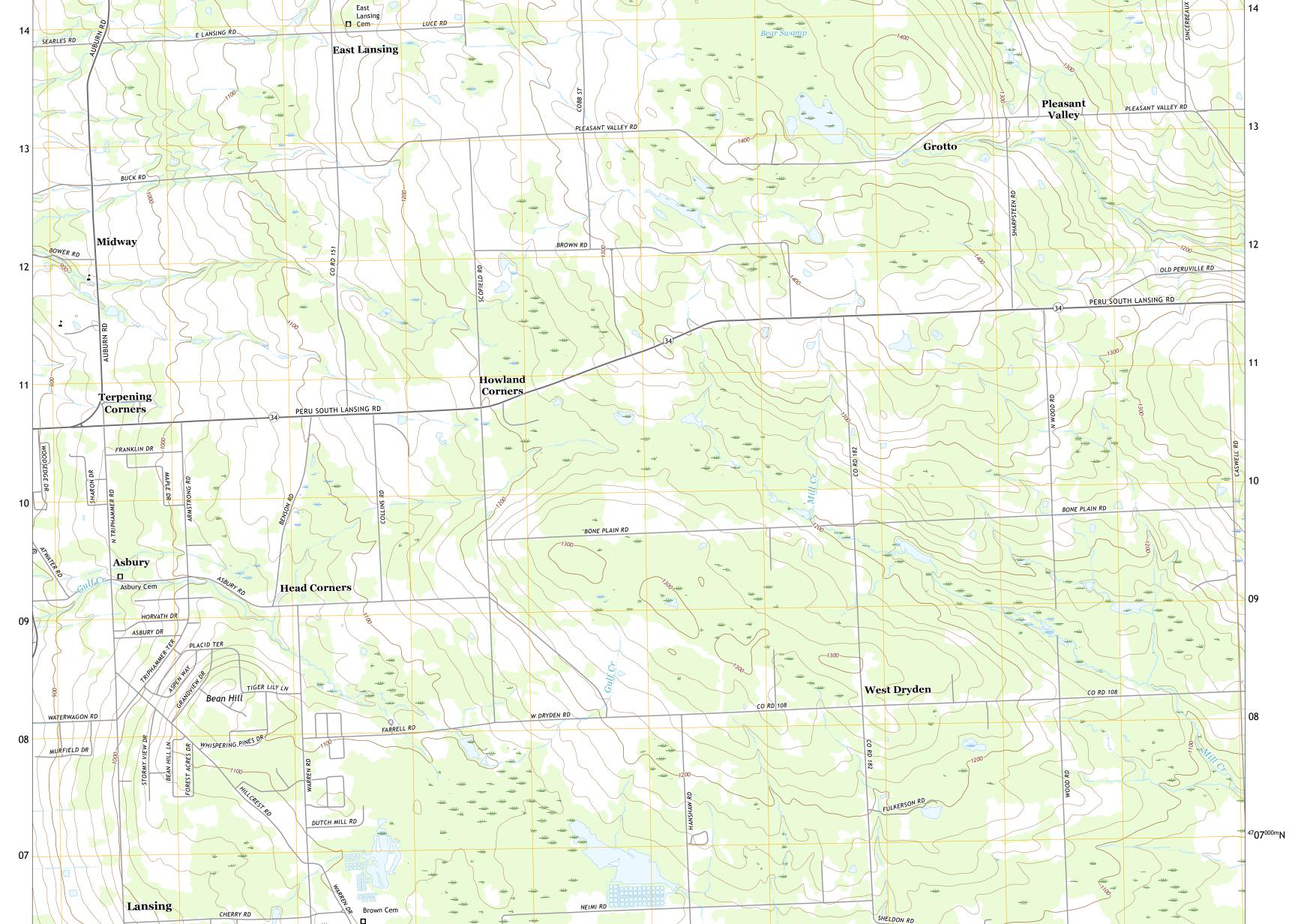
U.S. DEPARTMENT OF THE INTERIOR


CO RD 186

16



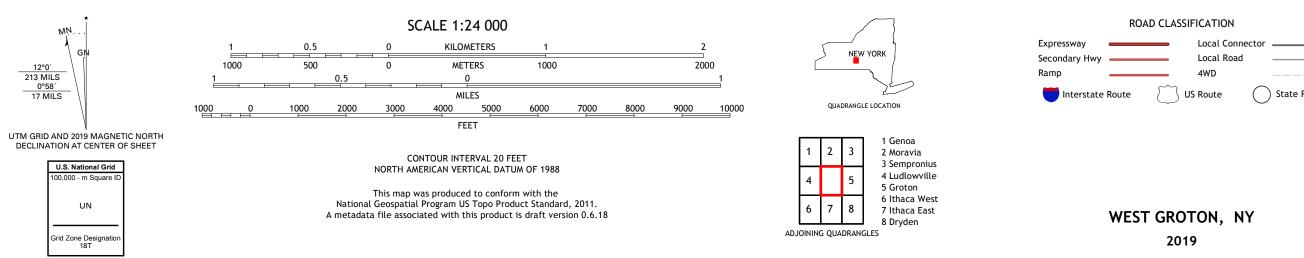






Produced by the United States Geological Survey North American Datum of 1983 (NAD83) World Geodetic System of 1984 (WGS84). Projection and 1 000-meter grid:Universal Transverse Mercator, Zone 18T This map is not a legal document. Boundaries may be generalized for this map scale. Private lands within government reservations may not be shown. Obtain permission before entering private lands.

Imagery.... Roads..... Names..... ......NAIP, September 2017 - December 2017 U.S. Census Bureau, 2016 .....GNIS, 1980 - 2017 .....National Hydrography Dataset, 1899 -.....National Elevation Dataset, ....Multiple sources; see metadata file 2017 -2019 1999 2018 Hydrography..... Contours.. Boundaries... Wetlands Inventory 1985 - 1986 ..FWS National Wetlands...



WEST GROTON QUADRANGLE

Groton

16

15

14

State Route

42.6250°