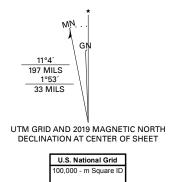




..FWS National Wetlands Inventory 1983 - 1985

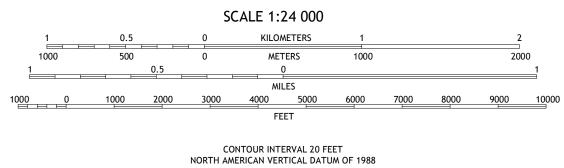
Produced by the United States Geological Survey

Boundaries...

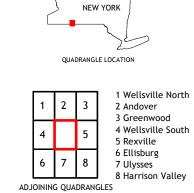


TM

Grid Zone Designation 18T



This map was produced to conform with the National Geospatial Program US Topo Product Standard, 2011. A metadata file associated with this product is draft version 0.6.18



Interstate Route

Secondary Hwy

ROAD CLASSIFICATION

US Route

Local Road

State Route

4WD