
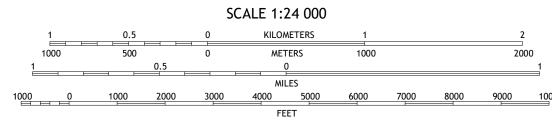


..FWS National Wetlands Inventory 2004 - 2007



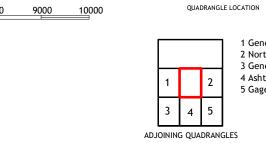
NG

Grid Zone Designation



CONTOUR INTERVAL 10 FEET NORTH AMERICAN VERTICAL DATUM OF 1988

This map was produced to conform with the National Geospatial Program US Topo Product Standard, 2011. A metadata file associated with this product is draft version 0.6.18



1 Geneva OE N 2 North Kingsville

3 Geneva 4 Ashtabula South 5 Gageville

