

Produced by the United States Geological Survey

North American Datum of 1983 (NAD83) World Geodetic System of 1984 (WGS84). Projection and 1 000-meter grid:Universal Transverse Mercator, Zone 17T


entering private lands.

Hydrography..... Contours....

Imagery.... Roads..... Names.....

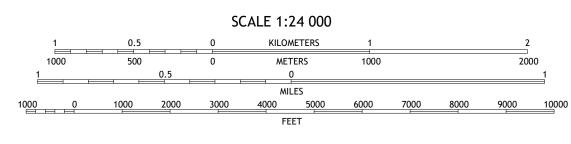
Boundaries...

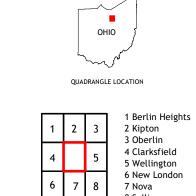
Wetlands...



U.S. National Grid 100,000 - m Square ID

Grid Zone Designation





ADJOINING QUADRANGLES

8 Sullivan

