
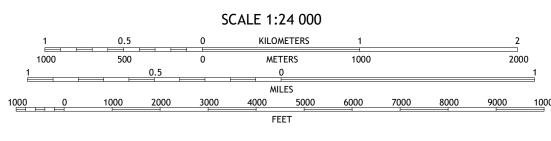


..FWS National Wetlands Inventory 2004 - 2007

Wetlands...

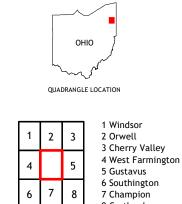


Grid Zone Designati 17T



CONTOUR INTERVAL 10 FEET NORTH AMERICAN VERTICAL DATUM OF 1988

This map was produced to conform with the National Geospatial Program US Topo Product Standard, 2011. A metadata file associated with this product is draft version 0.6.18



ADJOINING QUADRANGLES

8 Cortland

