


...........NAIP, July 2015 - October 2015 U.S. Census Bureau, 2016GNIS, 1979 - 2019

This map is not a legal document. Boundaries may be

entering private lands.

Imagery.... Roads..... Names.....

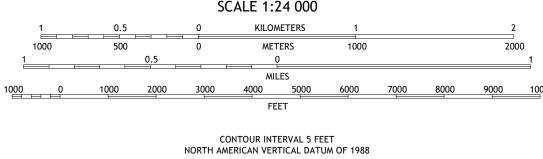
generalized for this map scale. Private lands within government reservations may not be shown. Obtain permission before



LF

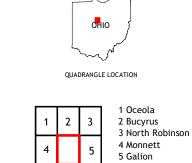
LE

Grid Zone Designation



This map was produced to conform with the National Geospatial Program US Topo Product Standard, 2011.

A metadata file associated with this product is draft version 0.6.18



ADJOINING QUADRANGLES

6 Marion East 7 Denmark

8 Mount Gilead

