


generalized for this map scale. Private lands within government reservations may not be shown. Obtain permission before entering private lands.NAIP, August 2015 - October 2015 U.S. Census Bureau, 2016GNIS, 1979 - 2019 Hydrography......National Hydrography Dataset, 2002
Contours......National Elevation Dataset, 2010
Boundaries......Multiple sources; see metadata file 2017 - 2018
Public Land Survey System.......BLM, 2017
Wetlands.....FWS National Wetlands Inventory 2004 - 2007

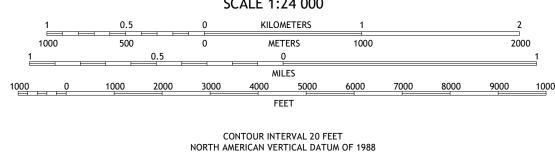
This map is not a legal document. Boundaries may be

Imagery.... Roads..... Names.....

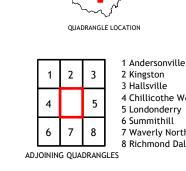


LD

Grid Zone Designati 17S



This map was produced to conform with the National Geospatial Program US Topo Product Standard, 2011. A metadata file associated with this product is draft version 0.6.18



Secondary Hwy

Interstate Route

Local Road

State Route

4WD

US Route