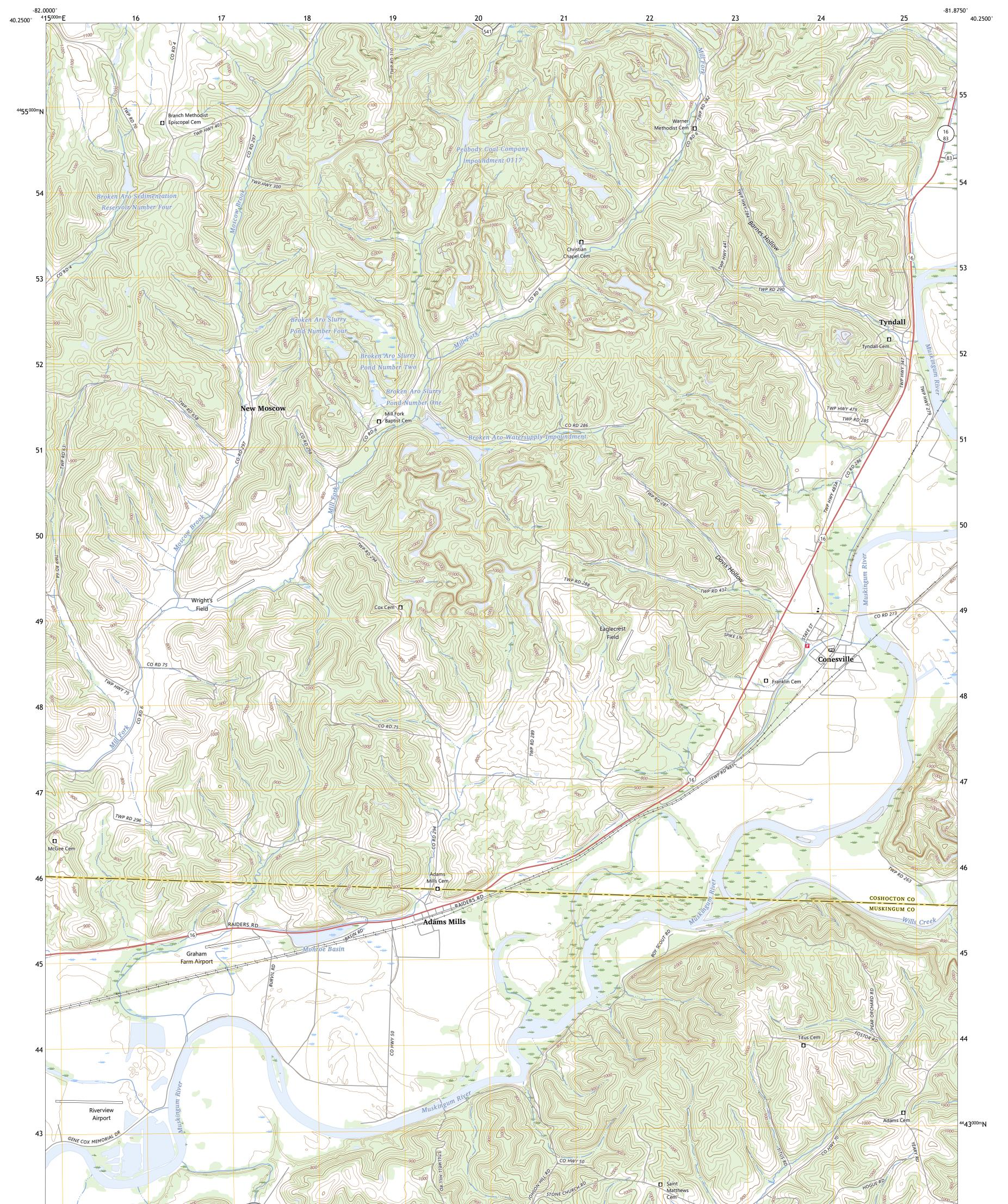





CONESVILLE QUADRANGLE OHIO 7.5-MINUTE SERIES





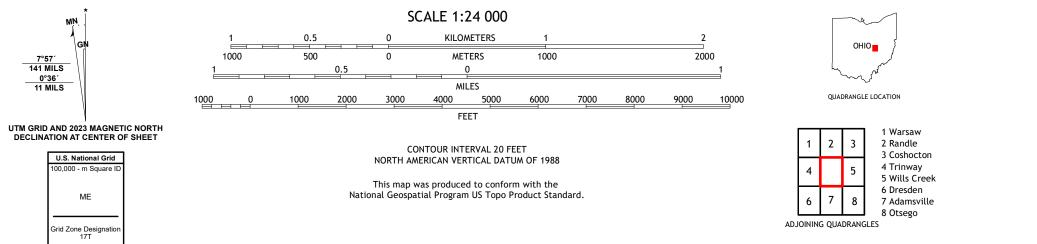
Produced by the United States Geological Survey North American Datum of 1983 (NAD83) World Geodetic System of 1984 (WGS84). Projection and 1 000-meter grid:Universal Transverse Mercator, Zone 17T This map is not a legal document. Boundaries may be generalized for this map scale. Private lands within government reservations may not be shown. Obtain permission before entering private lands.

MN

7°57′ 141 MILS

0°36´ 11 MILS

\GI





CONESVILLE, OH

2023

