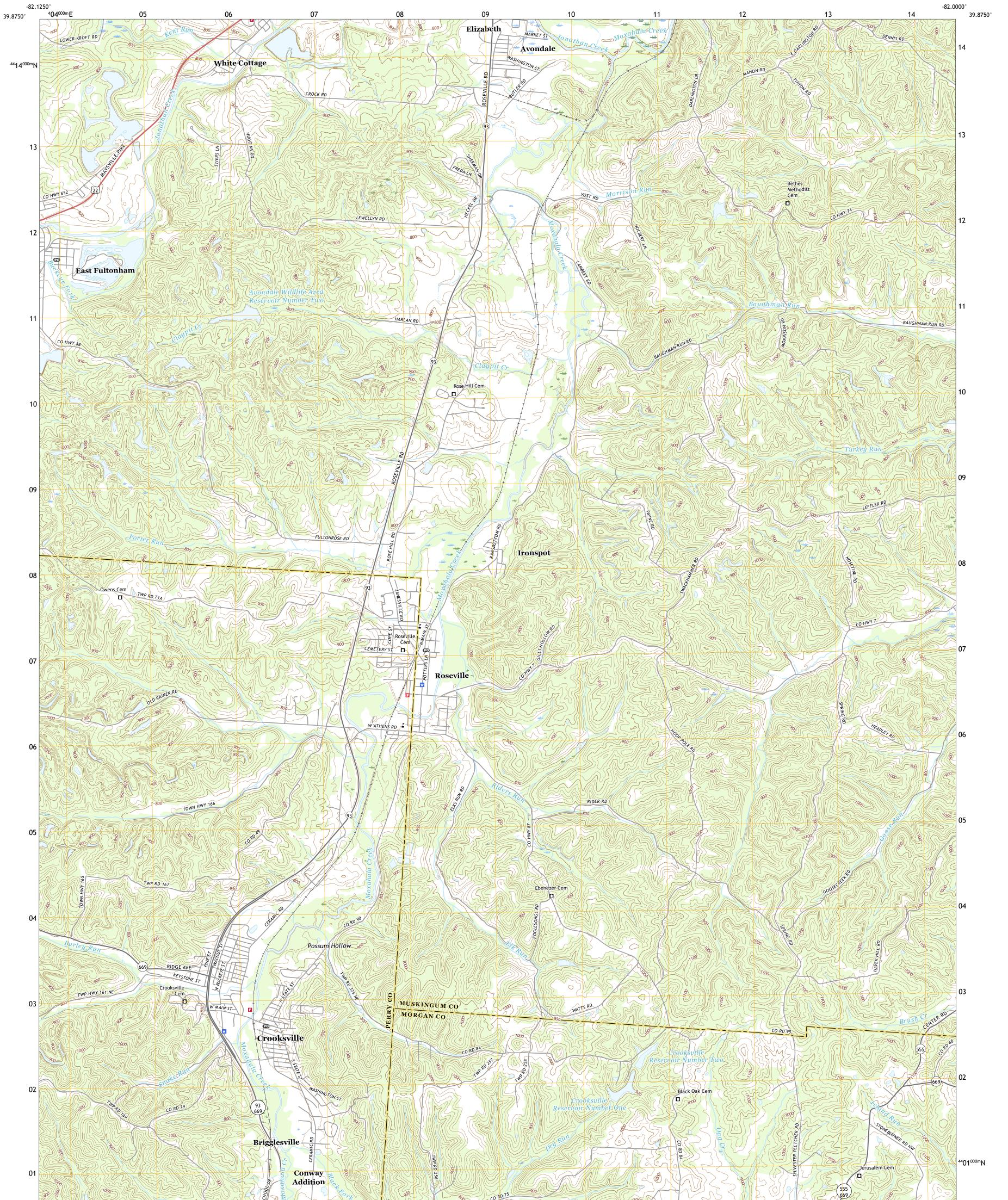
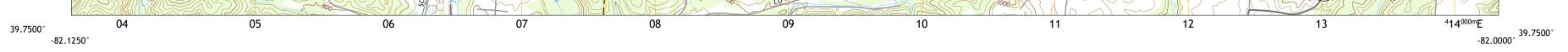


## U.S. DEPARTMENT OF THE INTERIOR U.S. GEOLOGICAL SURVEY



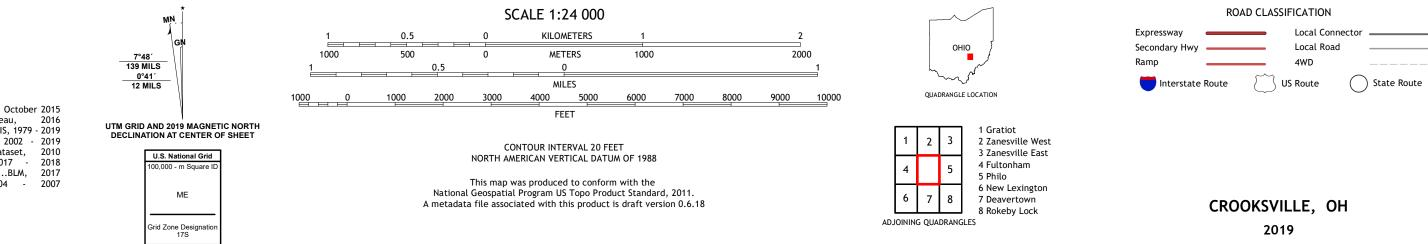
CROOKSVILLE QUADRANGLE OHIO 7.5-MINUTE SERIES





Produced by the United States Geological Survey North American Datum of 1983 (NAD83) World Geodetic System of 1984 (WGS84). Projection and 1 000-meter grid:Universal Transverse Mercator, Zone 175 This map is not a legal document. Boundaries may be generalized for this map scale. Private lands within government reservations may not be shown. Obtain permission before entering private lands.

Imagery......NAIP, August 2015 - October 2015 Roads......OKIP, August 2015 - October 2015 Names.......GNIS, 1979 - 2019 Hydrography......GNIS, 1979 - 2019 Contours.....National Hydrography Dataset, 2002 - 2019 Contours.....National Elevation Dataset, 2010 Boundaries.....Multiple sources; see metadata file 2017 - 2018 Public Land Survey System......BLM, 2017 Wetlands......FWS National Wetlands Inventory 2004 - 2007



## NSN. 7643016387518 NGA REF NO. US GS X 24 K 10798