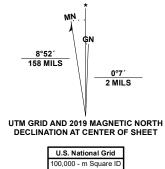


This map is not a legal document. Boundaries may be

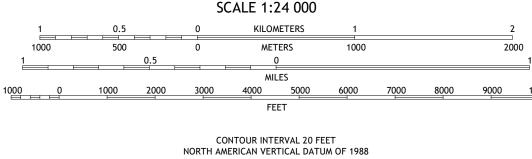
entering private lands.

Imagery.... Roads..... Names.....

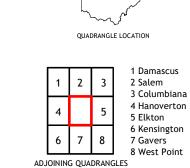
generalized for this map scale. Private lands within government reservations may not be shown. Obtain permission before



Grid Zone Designati 17T



This map was produced to conform with the National Geospatial Program US Topo Product Standard, 2011. A metadata file associated with this product is draft version 0.6.18





LISBON, OH

2019