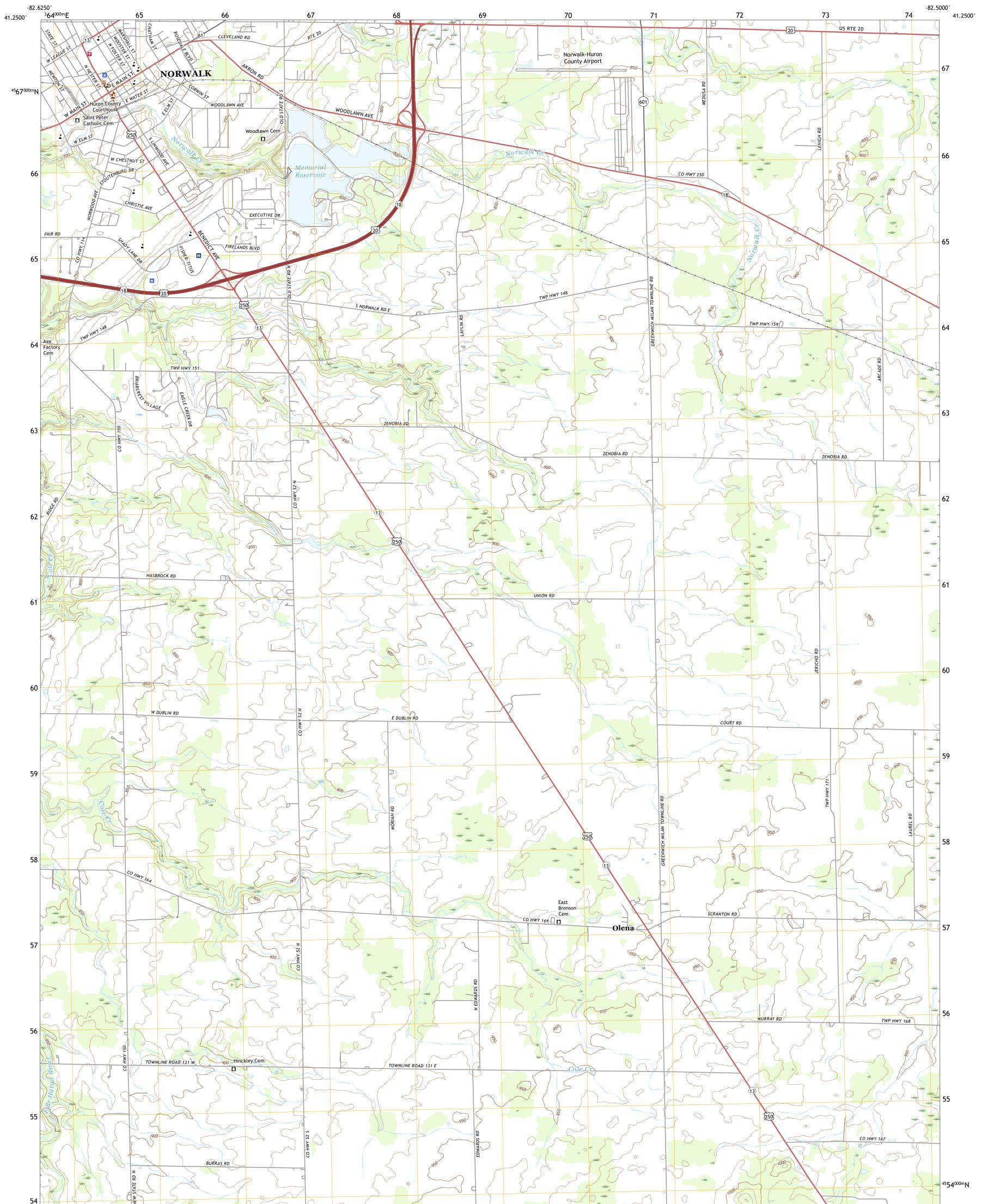



U.S. DEPARTMENT OF THE INTERIOR U.S. GEOLOGICAL SURVEY



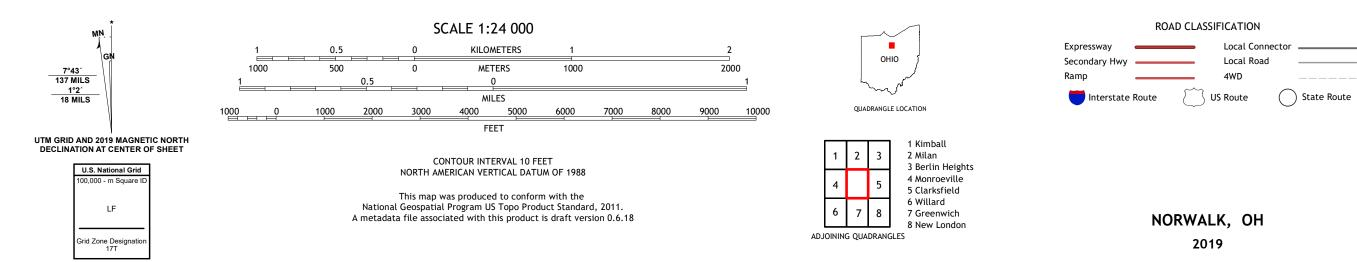
NORWALK QUADRANGLE OHIO - HURON COUNTY 7.5-MINUTE SERIES





Produced by the United States Geological Survey North American Datum of 1983 (NAD83) World Geodetic System of 1984 (WGS84). Projection and 1 000-meter grid:Universal Transverse Mercator, Zone 17T This map is not a legal document. Boundaries may be generalized for this map scale. Private lands within government reservations may not be shown. Obtain permission before entering private lands.

Imagery......NAIP, July 2015 - October 2015Roads.....U.S. Census Bureau, 2016Names......GNIS, 1979 - 2019Hydrography.....National Hydrography Dataset, 1899 - 2018Contours.....National Elevation Dataset, 2010Boundaries....Multiple sources; see metadata file 2017 - 2018Wetlands.....FWS National Wetlands Inventory 2004 - 2007



NSN. 76430163X24K32590