


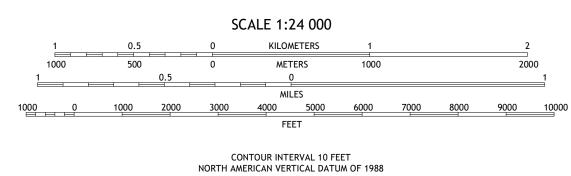
..FWS National Wetlands Inventory 2004 - 2007



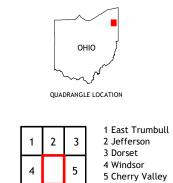
NG

NF

Grid Zone Designation



This map was produced to conform with the National Geospatial Program US Topo Product Standard, 2011. A metadata file associated with this product is draft version 0.6.18



ADJOINING QUADRANGLES

6 West Farmington 7 Bristolville

8 Gustavus





