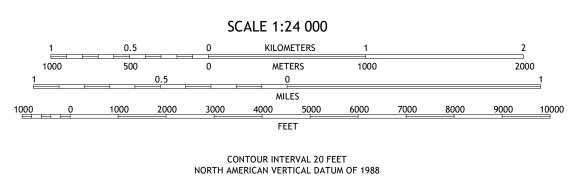


Grid Zone Designation

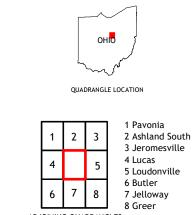
84

40.6250°

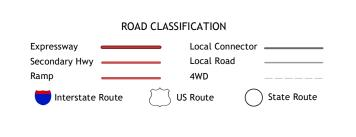
-82.3750°



This map was produced to conform with the National Geospatial Program US Topo Product Standard, 2011. A metadata file associated with this product is draft version 0.6.18



ADJOINING QUADRANGLES



-82.2500° 40.6250°