
7.5-MINUTE SERIES





Produced by the United States Geological Survey

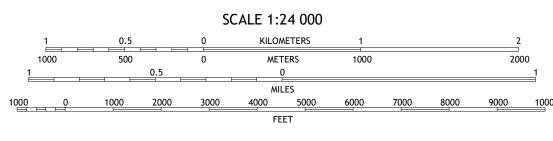
Boundaries.....



LE

Grid Zone Designa

17S 40°N



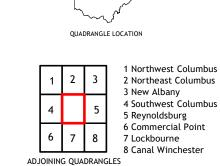
CONTOUR INTERVAL 10 FEET

NORTH AMERICAN VERTICAL DATUM OF 1988

This map was produced to conform with the

National Geospatial Program US Topo Product Standard, 2011.

A metadata file associated with this product is draft version 0.6.18



ROAD CLASSIFICATION

State Route