
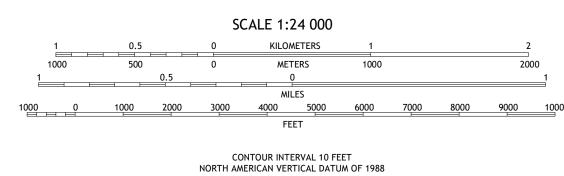


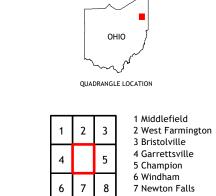
..FWS National Wetlands Inventory 2004 - 2007



Grid Zone Designati 17T



This map was produced to conform with the National Geospatial Program US Topo Product Standard, 2011. A metadata file associated with this product is draft version 0.6.18



ADJOINING QUADRANGLES

8 Warren

