

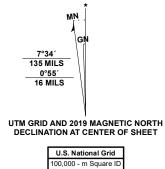
Hydrography.......National Hydrography Dataset, 1899 - 2019
Contours.......National Elevation Dataset, 2010
Boundaries......Multiple sources; see metadata file 2017 - 2018
Public Land Survey System........BLM, 2017
Wetlands.....FWS National Wetlands Inventory 2004 - 2007

This map is not a legal document. Boundaries may be

entering private lands.

Imagery..... Roads..... Names.....

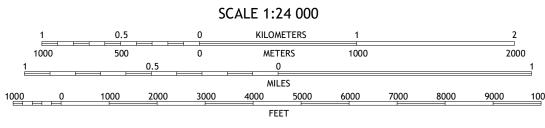
generalized for this map scale. Private lands within government reservations may not be shown. Obtain permission before

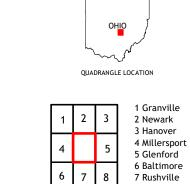


LE

Grid Zone Designati

17S 40°N





ADJOINING QUADRANGLES

8 Somerset

