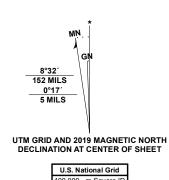
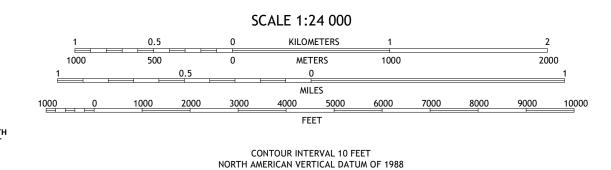


-81.5000°

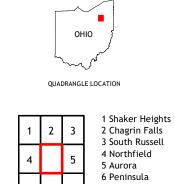


Grid Zone Designati 17T



This map was produced to conform with the National Geospatial Program US Topo Product Standard, 2011.

A metadata file associated with this product is draft version 0.6.18



ADJOINING QUADRANGLES

7 Hudson

8 Kent



