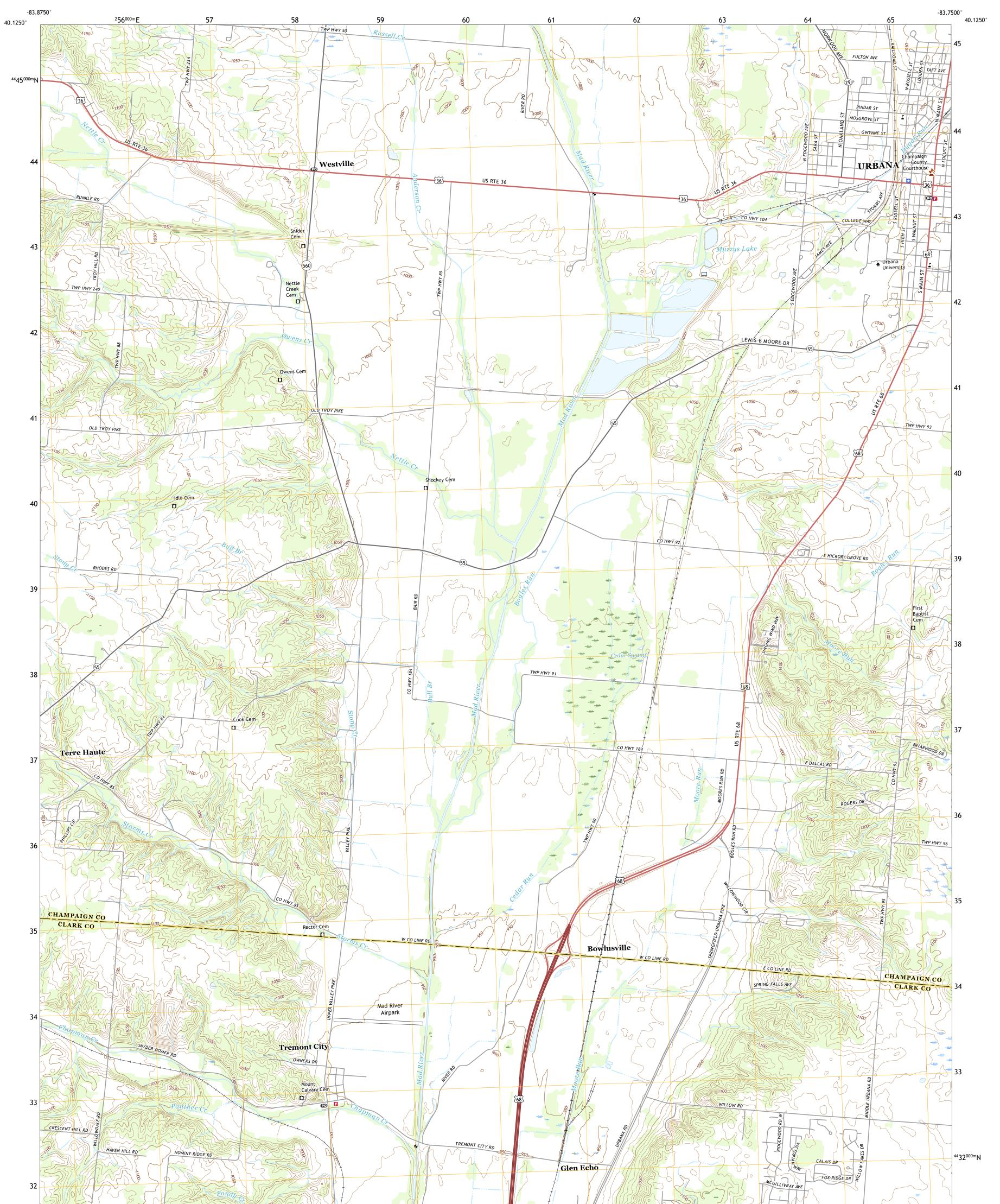
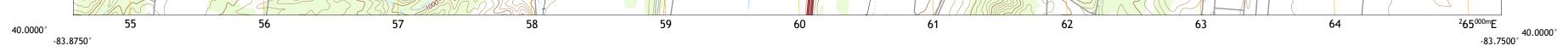


U.S. DEPARTMENT OF THE INTERIOR U.S. GEOLOGICAL SURVEY



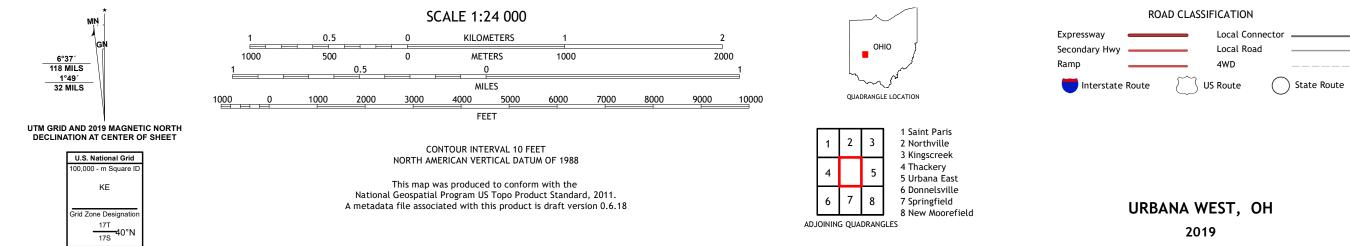
URBANA WEST QUADRANGLE OHIO 7.5-MINUTE SERIES





Produced by the United States Geological Survey North American Datum of 1983 (NAD83) World Geodetic System of 1984 (WGS84). Projection and 1 000-meter grid:Universal Transverse Mercator, Zone 17T\17S This map is not a legal document. Boundaries may be generalized for this map scale. Private lands within government reservations may not be shown. Obtain permission before entering private lands.

Imagery.... Roads..... Names.....NAIP, September 2015 - October 2015 U.S. Census Bureau, 2016GNIS, 1979 - 2019



NSN. 7 6 4 3 0 1 6 3 8 8 0 3 1 NGA REF NO. US GSX24 K 4 6 4 5 3
