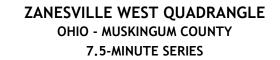
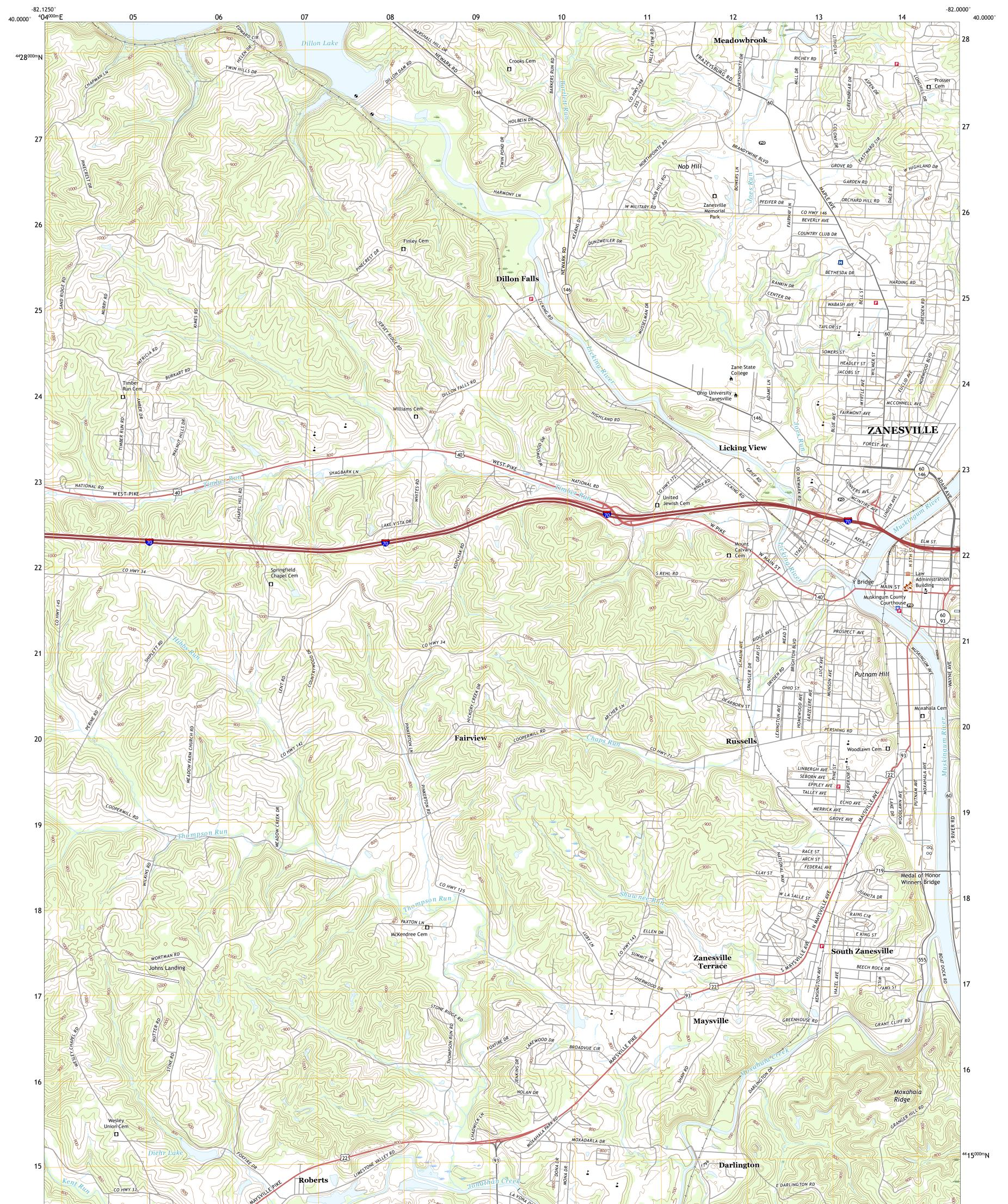
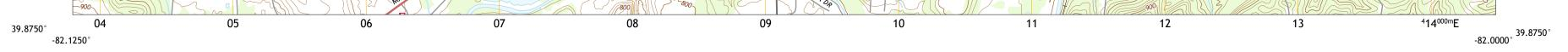


U.S. DEPARTMENT OF THE INTERIOR U.S. GEOLOGICAL SURVEY









Produced by the United States Geological Survey North American Datum of 1983 (NAD83) World Geodetic System of 1984 (WGS84). Projection and 1 000-meter grid:Universal Transverse Mercator, Zone 175 This map is not a legal document. Boundaries may be generalized for this map scale. Private lands within government reservations may not be shown. Obtain permission before entering private lands.

ImageryNAIP, August 2015 - October 2015RoadsU.S.CensusBureau,2016NamesGNIS, 1979 - 2019HydrographyNationalHydrographyDataset,2006ContoursNationalElevationDataset,2010BoundariesMultiple sources;seemetadatafile2017 -2018PublicLandSurveySystemBLM,20172007WetlandsInventory2004 -20072007

