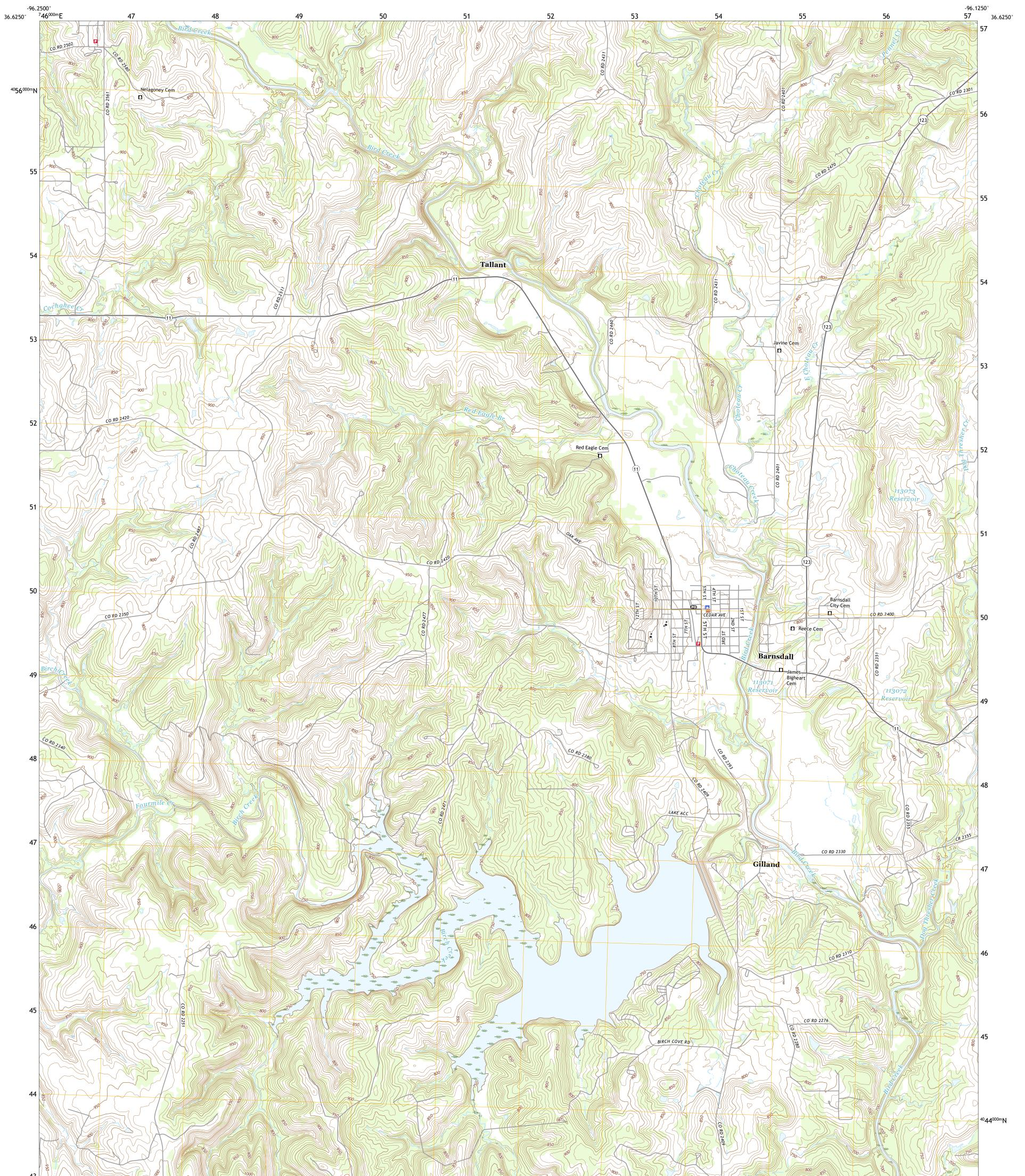



U.S. DEPARTMENT OF THE INTERIOR U.S. GEOLOGICAL SURVEY

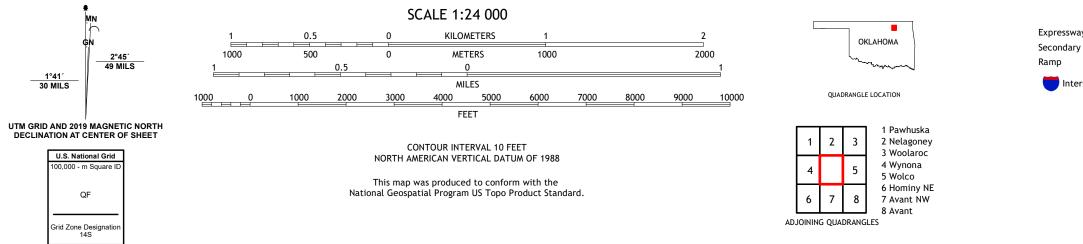


BARNSDALL QUADRANGLE OKLAHOMA - OSAGE COUNTY 7.5-MINUTE SERIES





Produced by the United States Geological Survey North American Datum of 1983 (NAD83) World Geodetic System of 1984 (WGS84). Projection and 1 000-meter grid:Universal Transverse Mercator, Zone 14S This map is not a legal document. Boundaries may be generalized for this map scale. Private lands within government reservations may not be shown. Obtain permission before entering private lands.



 Expressway
 Local Connector

 Secondary Hwy
 Local Road

 Ramp
 4WD

 Interstate Route
 US Route

NSN. 7643016388169 NGA REF NO.U S G S X 24 K 24 5 7

