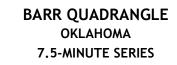
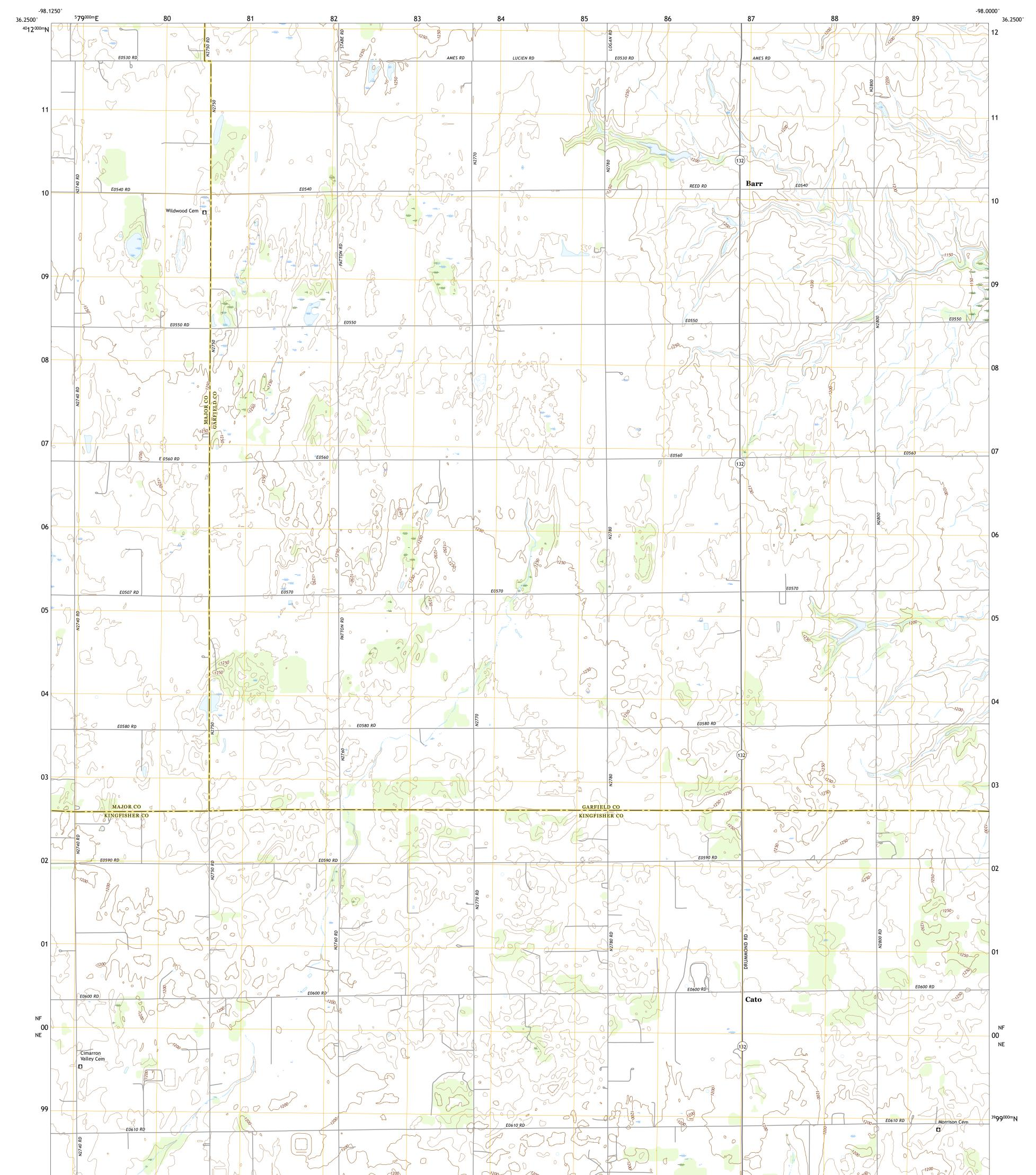


U.S. DEPARTMENT OF THE INTERIOR U.S. GEOLOGICAL SURVEY









Produced by the United States Geological Survey North American Datum of 1983 (NAD83) World Geodetic System of 1984 (WGS84). Projection and 1 000-meter grid:Universal Transverse Mercator, Zone 145 This map is not a legal document. Boundaries may be generalized for this map scale. Private lands within government reservations may not be shown. Obtain permission before entering private lands.

Imagery..... Roads..... Names.....NAIP, May 2017 - July 2017 U.S. Census Bureau, 2015 - 2018GNIS, 1979 - 2009

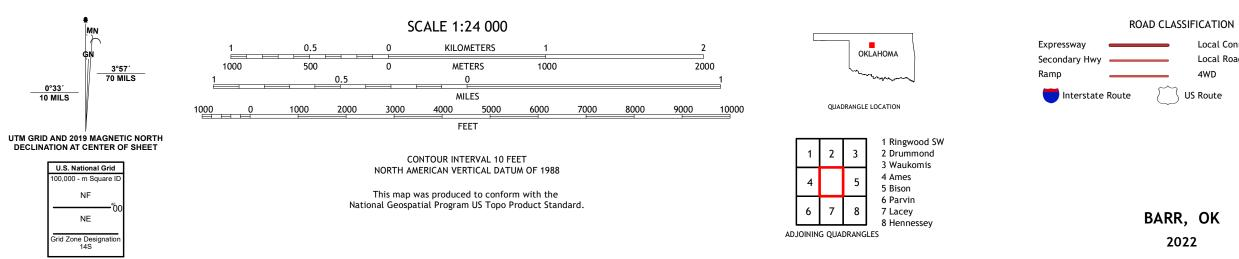
 National
 Hydrography
 Dataset, 2002 - 2018

 Contours
 National
 Elevation
 Dataset, 2016

 Boundaries
 Multiple
 sources; see
 metadata
 file
 2019 - 2021

 Public
 Land
 Survey
 System
 BLM, 2021

 Wetlands
 FWS
 National
 Wetlands
 Inventory
 1981 - 2014





Local Connector

State Route

Local Road

4WD

2022