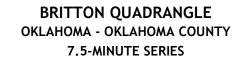
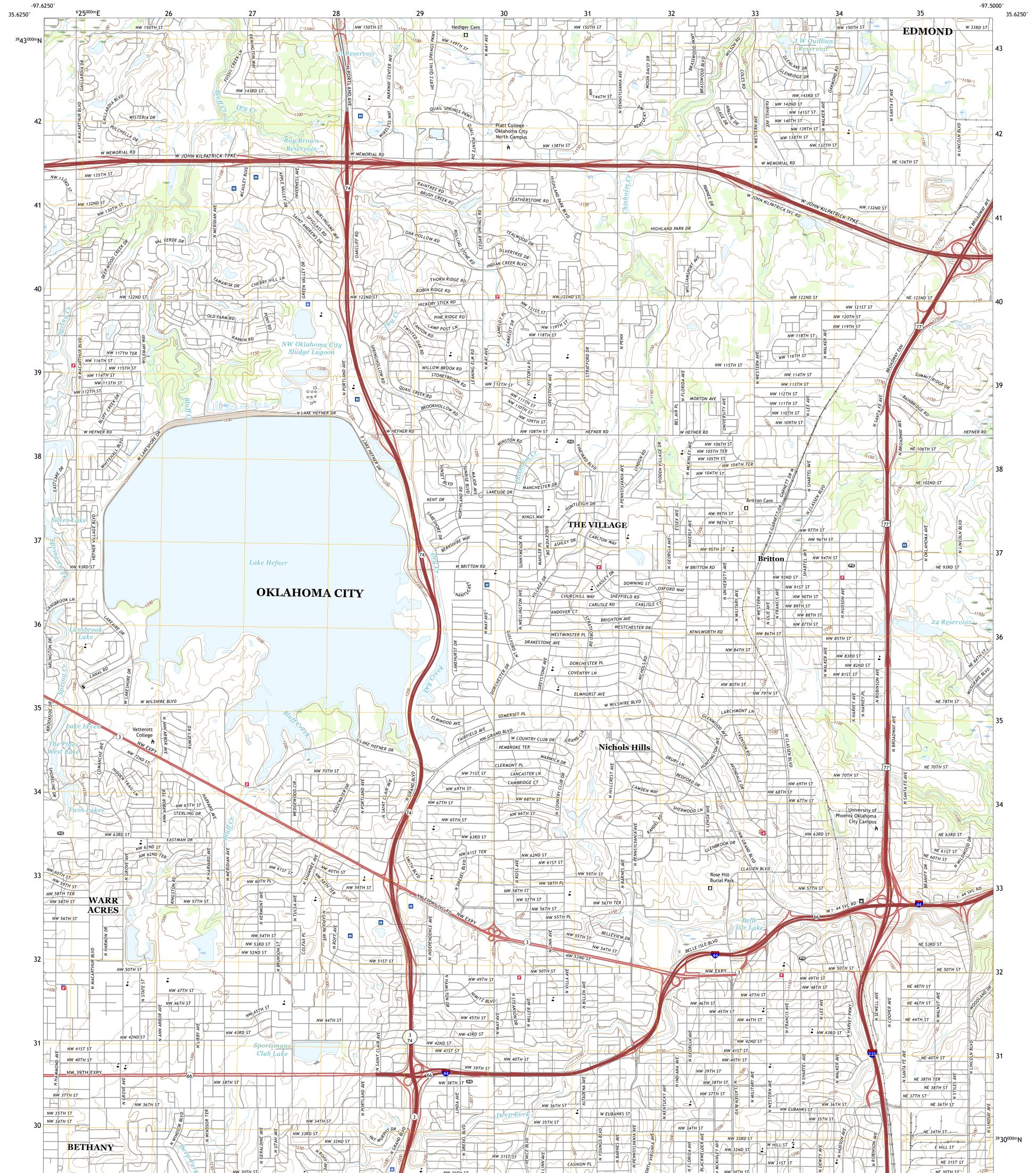


U.S. DEPARTMENT OF THE INTERIOR U.S. GEOLOGICAL SURVEY



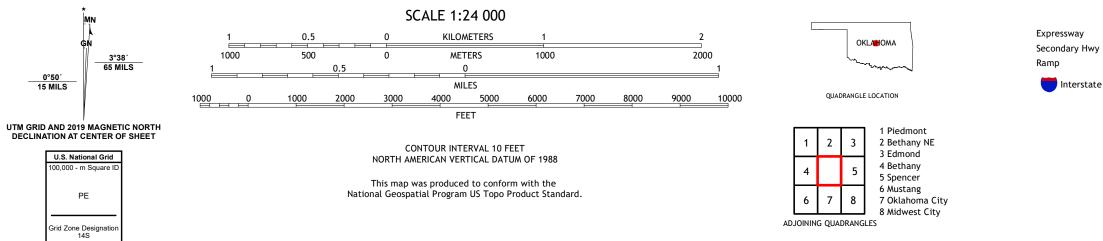






Produced by the United States Geological Survey North American Datum of 1983 (NAD83) World Geodetic System of 1984 (WGS84). Projection and 1 000-meter grid:Universal Transverse Mercator, Zone 14S This map is not a legal document. Boundaries may be generalized for this map scale. Private lands within government reservations may not be shown. Obtain permission before entering private lands.

......NAIP, May 2017 - July 2017 U.S. Census Bureau, 2015 - 2018GNIS, 1979 - 2021 Imagery.... Roads. Names.... ..National Hydrography Dataset, 2002 - 2018 Hydrography..... Contours...... Boundaries.....National Elevation Dataset, 2021Nultiple sources; see metadata file 2019 - 2021 Public Land Survey System.....BLM, 2021 WetlandsFWS Wetlands..... National Inventory 1981





BRITTON, OK

2022

