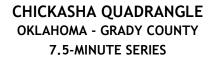
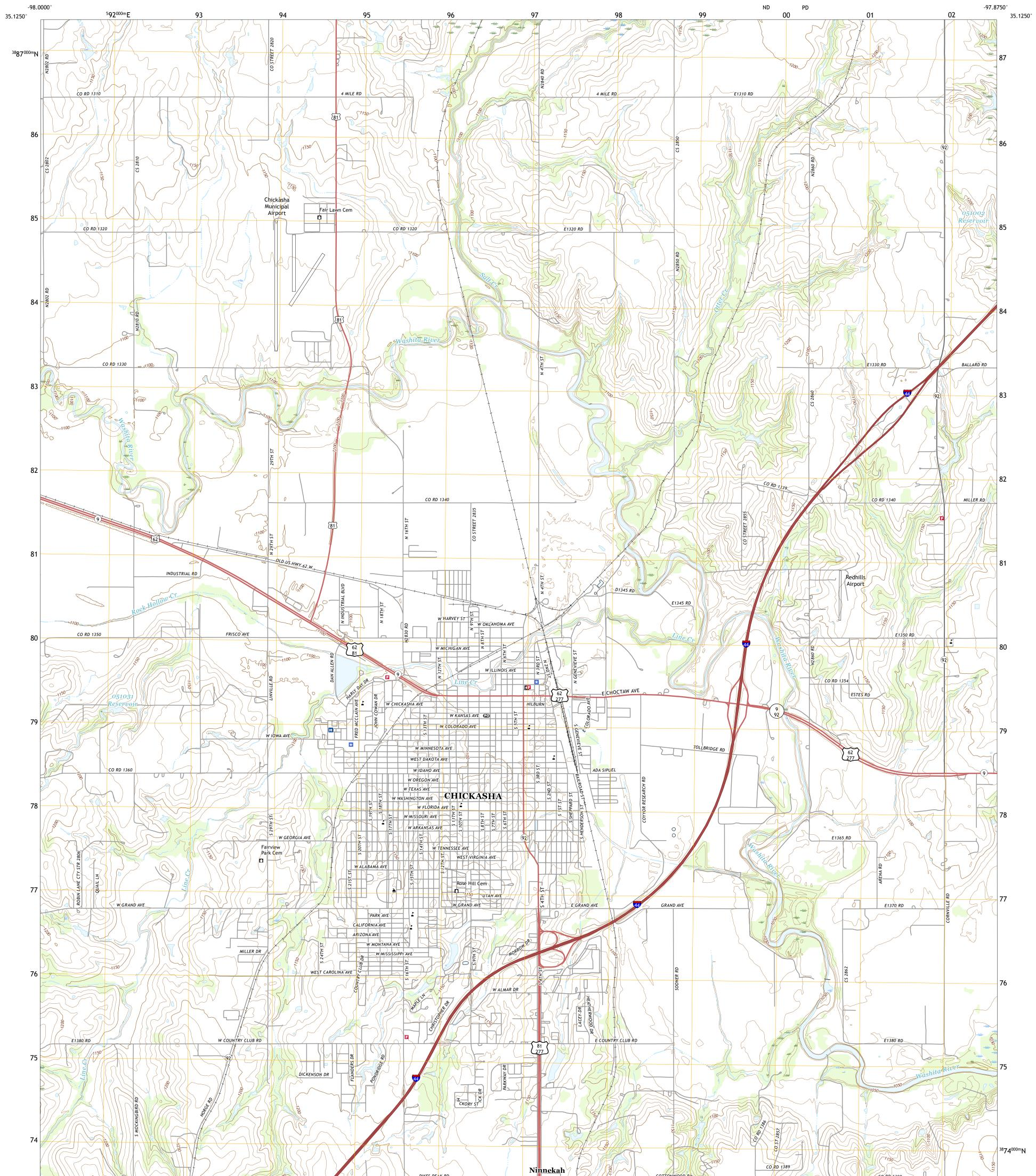



U.S. DEPARTMENT OF THE INTERIOR U.S. GEOLOGICAL SURVEY



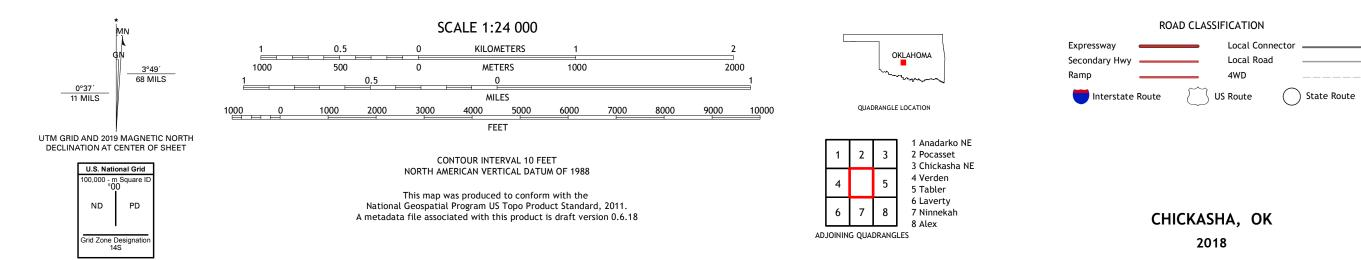






Produced by the United States Geological Survey North American Datum of 1983 (NAD83) World Geodetic System of 1984 (WGS84). Projection and 1 000-meter grid:Universal Transverse Mercator, Zone 14S This map is not a legal document. Boundaries may be generalized for this map scale. Private lands within government reservations may not be shown. Obtain permission before entering private lands.

Imagery......NAIP, May 2017 - July 2017Roads......U.S. Census Bureau, 2015 - 2018Names......GNIS, 1979 - 2018Hydrography.....National Hydrography Dataset, 2006 - 2018Contours.....National Elevation Dataset, 2012Boundaries.....Multiple sources; see metadata file 2016 - 2017Public Land Survey System.....BLM, 2018Wetlands.....FWS National Wetlands Inventory 1981



NSN. 7 6 4 3 0 1 6 3 8 8 3 0 6 NGA REF NO. US GS X 2 4 K 8 4 7 9