
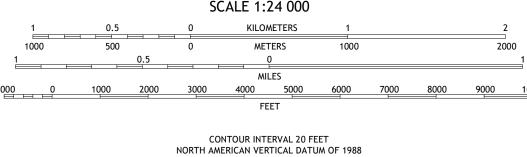


generalized for this map scale. Private lands within government reservations may not be shown. Obtain permission before

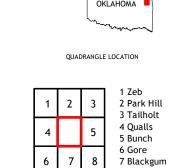


UV

Grid Zone Designation



This map was produced to conform with the National Geospatial Program US Topo Product Standard.



ADJOINING QUADRANGLES

8 Marble City



COOKSON, OK

2022