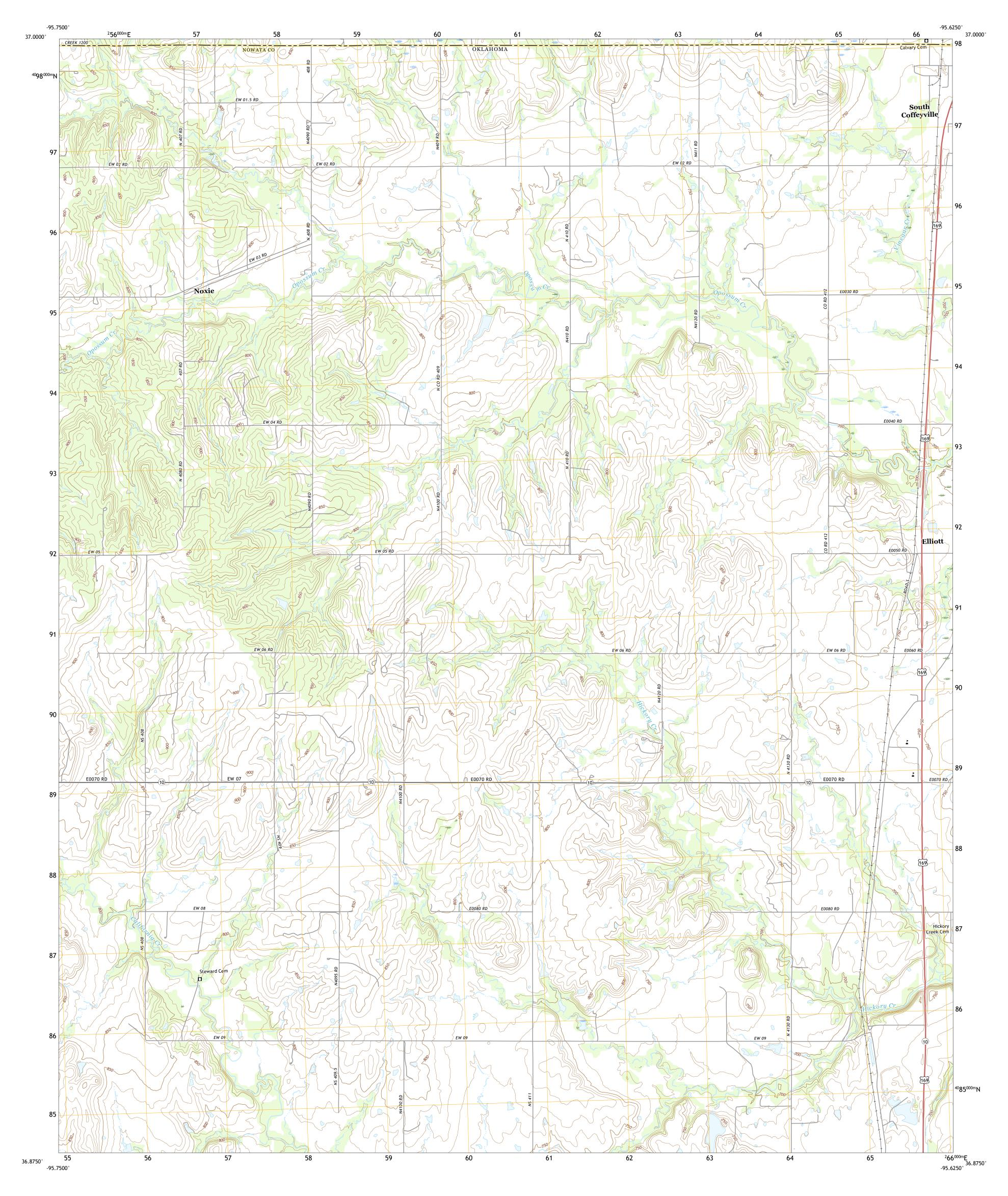




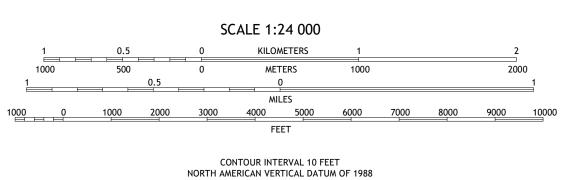
U.S. DEPARTMENT OF THE INTERIOR
U.S. GEOLOGICAL SURVEY







Grid Zone Designation



This map was produced to conform with the National Geospatial Program US Topo Product Standard.



ADJOINING QUADRANGLES

6 Blue Mound 7 Delaware 8 Childers



ELLIOTT, OK, KS

2022