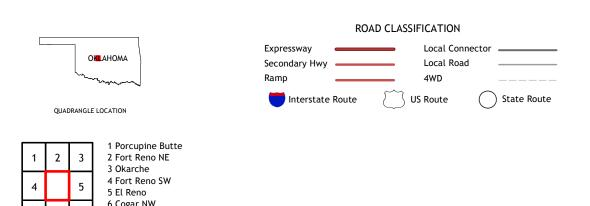
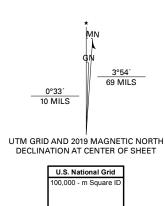


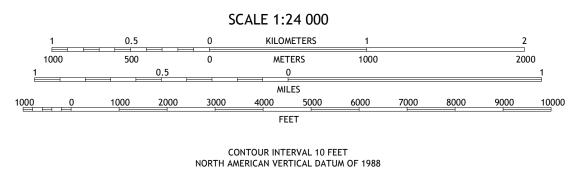
The National Map
US Topo



Produced by the United States Geological Survey North American Datum of 1983 (NAD83) World Geodetic System of 1984 (WGS84). Projection and 1 000-meter grid:Universal Transverse Mercator, Zone 14S This map is not a legal document. Boundaries may be generalized for this map scale. Private lands within government reservations may not be shown. Obtain permission before entering private lands. Imagery.... Roads..... Names..... Hydrography.......National Hydrography Dataset, 2002 - 2018
Contours.......National Elevation Dataset, 2016
Boundaries......Multiple sources; see metadata file 2016 - 2017
Public Land Survey System.......BLM, 2018
Wetlands.....FWS National Wetlands Inventory 1981 - 2014



Grid Zone Designation 14S



This map was produced to conform with the National Geospatial Program US Topo Product Standard, 2011.

A metadata file associated with this product is draft version 0.6.18

