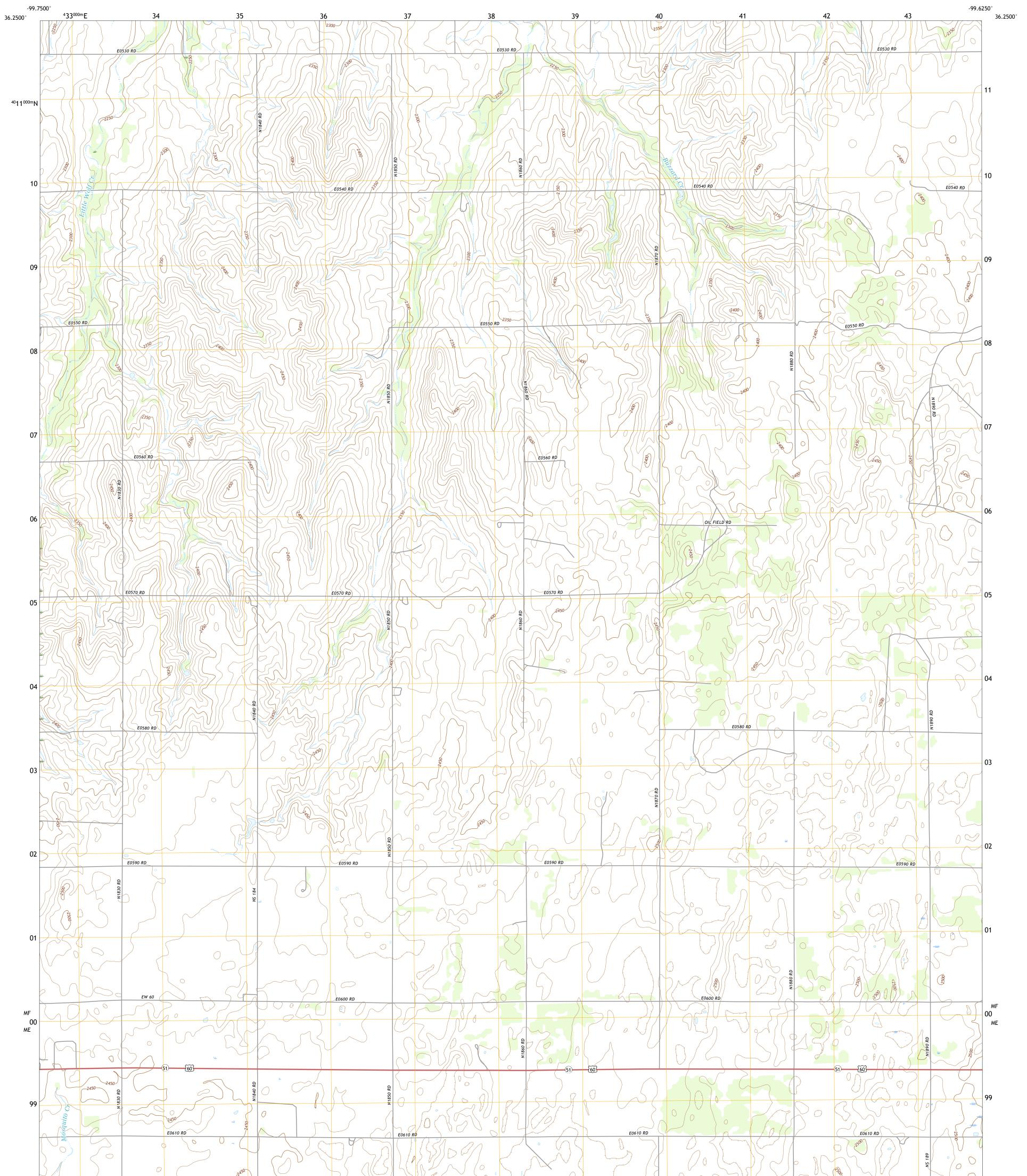
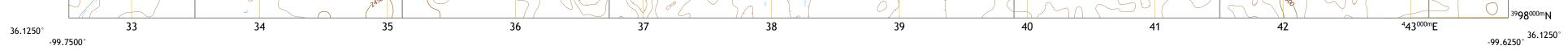


U.S. DEPARTMENT OF THE INTERIOR U.S. GEOLOGICAL SURVEY



HARMON NW QUADRANGLE OKLAHOMA - ELLIS COUNTY 7.5-MINUTE SERIES





Produced by the United States Geological Survey North American Datum of 1983 (NAD83) World Geodetic System of 1984 (WGS84). Projection and 1 000-meter grid:Universal Transverse Mercator, Zone 14S This map is not a legal document. Boundaries may be generalized for this map scale. Private lands within government reservations may not be shown. Obtain permission before entering private lands.

Imagery.... Roads..... Names.....NAIP, May 2017 - July 2017 U.S. Census Bureau, 2015 - 2018GNIS, Not Available

 Hydrography
 National Hydrography Dataset, 2005 - 2018


 Contours
 National Elevation Dataset, 2000 - 2018

 Boundaries
 Multiple sources; see metadata file 2016 - 2017

 Public
 Land
 Survey

 System
 BLM, 2018

Public Land Survey System...... Wetlands......FWS Nation National Wetlands 1983 Inventory



NSN. 7643016388564

State Route