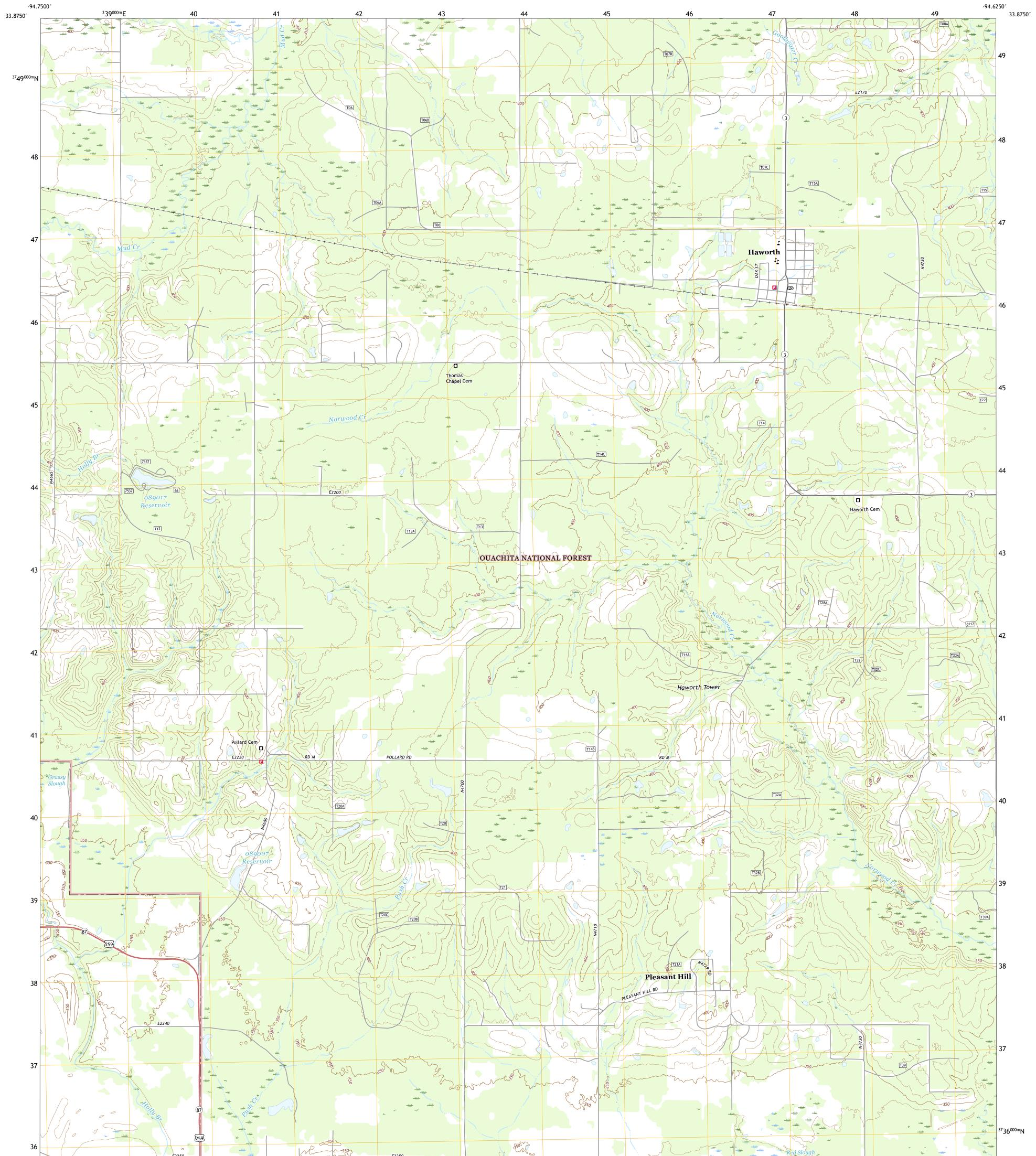


## U.S. DEPARTMENT OF THE INTERIOR U.S. GEOLOGICAL SURVEY



UTSIST STRUCT

HAWORTH QUADRANGLE OKLAHOMA - MCCURTAIN COUNTY 7.5-MINUTE SERIES





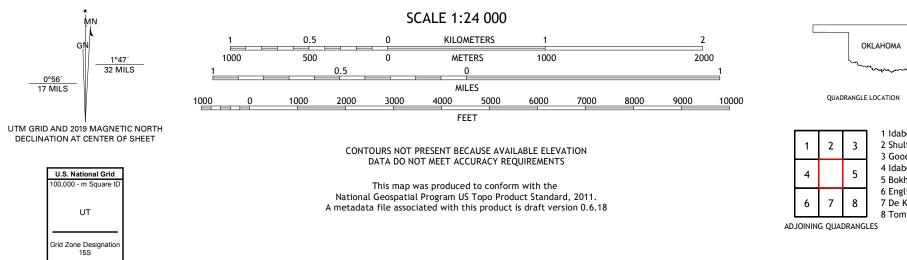
**Produced by the United States Geological Survey** North American Datum of 1983 (NAD83) World Geodetic System of 1984 (WGS84). Projection and 1 000-meter grid:Universal Transverse Mercator, Zone 15S This map is not a legal document. Boundaries may be generalized for this map scale. Private lands within government reservations may not be shown. Obtain permission before entering private lands. 

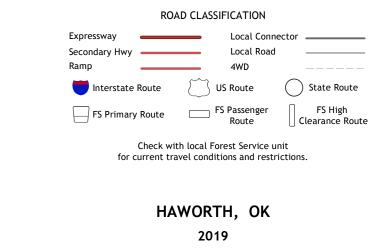
MN

GN

UT

0°56′ 17 MILS





ممسر يعمهم

1 Idabel

2 Shults

3 Goodwater 4 Idabel SE

5 Bokhoma

6 English

8 Tom

7 De Kalb NW

