


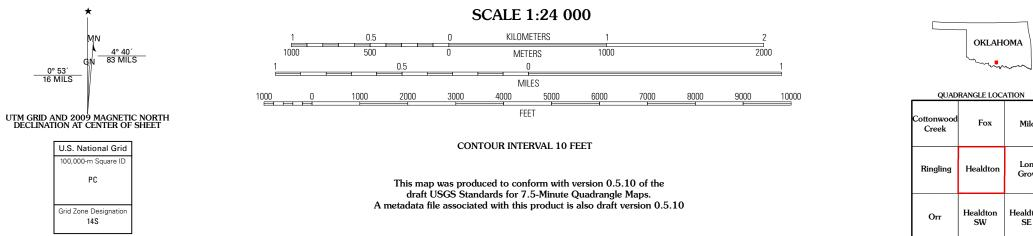
97°30'

2 120 000FEE





....NAIP, May 2008 ....National Transportation Dataset, 2006 .....GNIS, 2008 .....National Hydrography Dataset, 2008 .....National Elevation Dataset, 2007 Imagery..... Roads..... Names..... Hydrography.. Contours.....



<sup>6</sup>44

25'

OKLAHOMA

Fox

Healdton

Healdton SW


ADJOINING 7.5' QUADRANGLES

~~~

Milo

Lone Grove

Healdton SE



<sup>6</sup>49<sup>000m</sup>F

HEALDTON, OK

2009