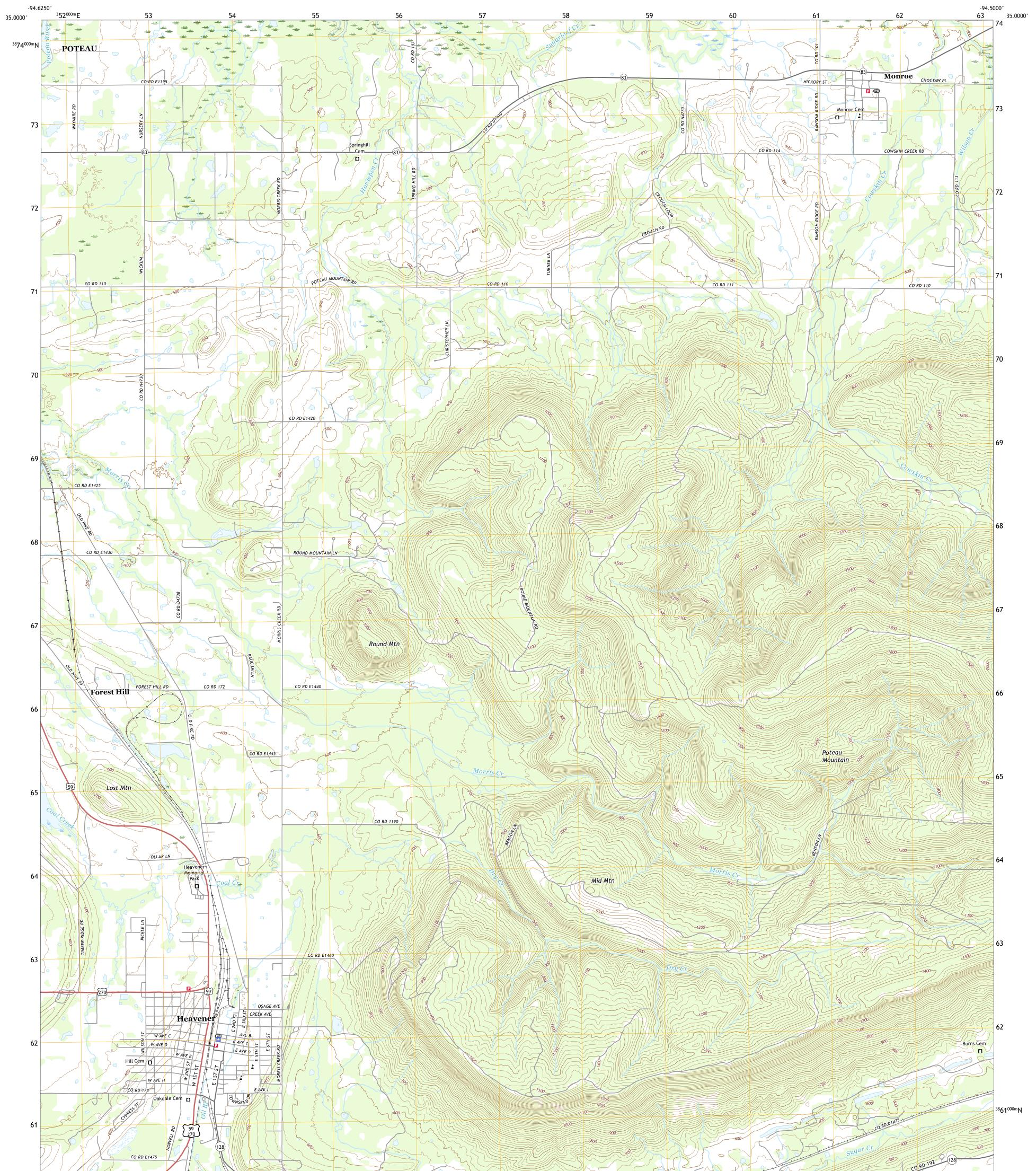

Science for a changing world

## U.S. DEPARTMENT OF THE INTERIOR U.S. GEOLOGICAL SURVEY



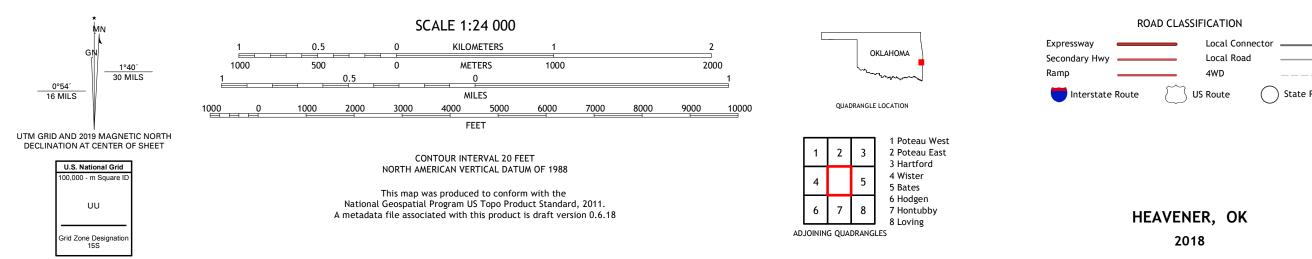
HEAVENER QUADRANGLE OKLAHOMA - LE FLORE COUNTY 7.5-MINUTE SERIES





Produced by the United States Geological Survey North American Datum of 1983 (NAD83) World Geodetic System of 1984 (WGS84). Projection and 1 000-meter grid:Universal Transverse Mercator, Zone 15S This map is not a legal document. Boundaries may be generalized for this map scale. Private lands within government reservations may not be shown. Obtain permission before entering private lands.

Imagery.... Roads..... Names..... Hydrography..... Contours.....Boundaries.....Mul Public Land Survey System..... Wetlands......FWS Nation National Wetlands 1980 Wetlands..... Inventory



## NSN. 7 6 4 3 0 1 6 3 8 8 5 8 1 NGA REF NO. US GS X 2 4 K 1 9 9 3 8

\_\_\_\_

State Route