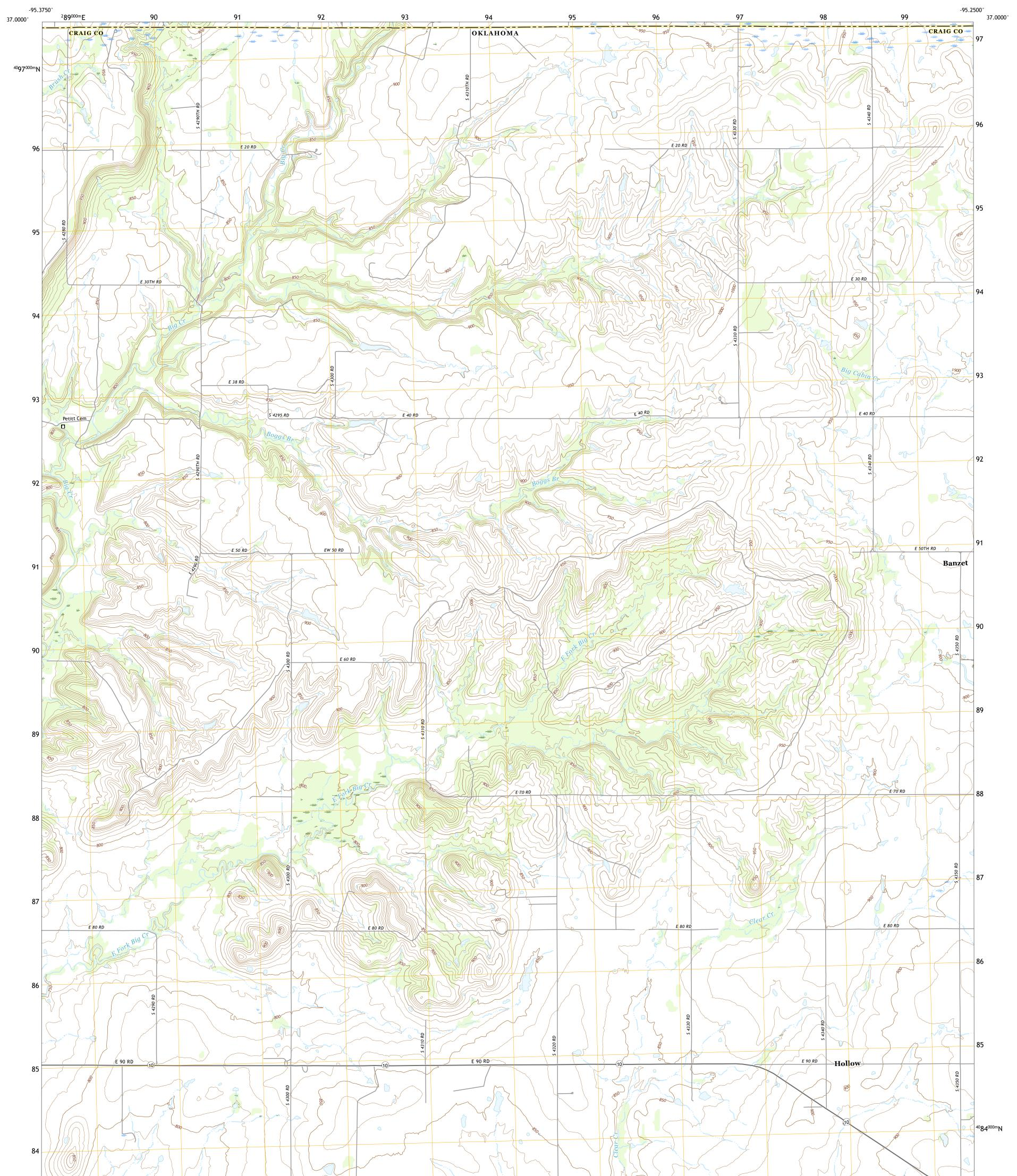
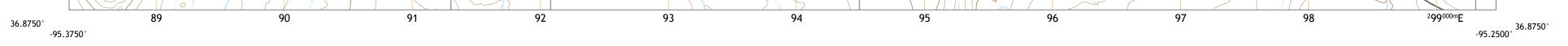


U.S. DEPARTMENT OF THE INTERIOR U.S. GEOLOGICAL SURVEY




HOLLOW QUADRANGLE OKLAHOMA - KANSAS 7.5-MINUTE SERIES





Produced by the United States Geological Survey North American Datum of 1983 (NAD83) World Geodetic System of 1984 (WGS84). Projection and 1 000-meter grid:Universal Transverse Mercator, Zone 155 This map is not a legal document. Boundaries may be generalized for this map scale. Private lands within government reservations may not be shown. Obtain permission before entering private lands.



NSN. 7 6 4 3 0 1 6 3 8 8 6 1 3 NGA REF NO. US GSX24 K 207 5 5