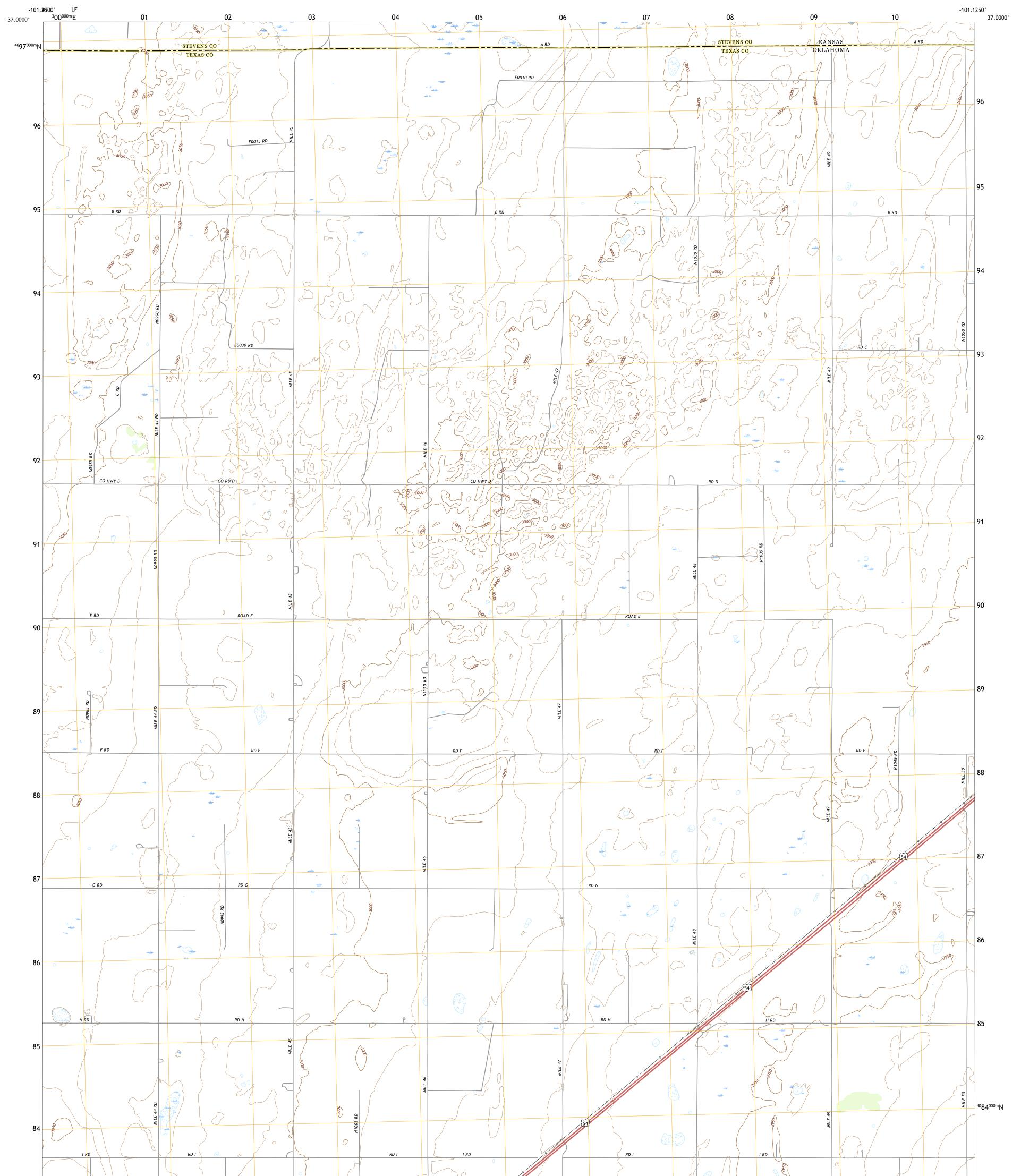
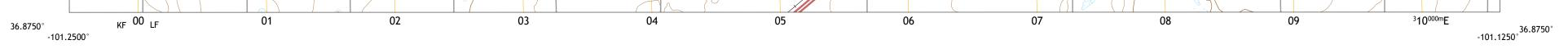


U.S. DEPARTMENT OF THE INTERIOR U.S. GEOLOGICAL SURVEY



HOOKER NW QUADRANGLE OKLAHOMA - KANSAS 7.5-MINUTE SERIES



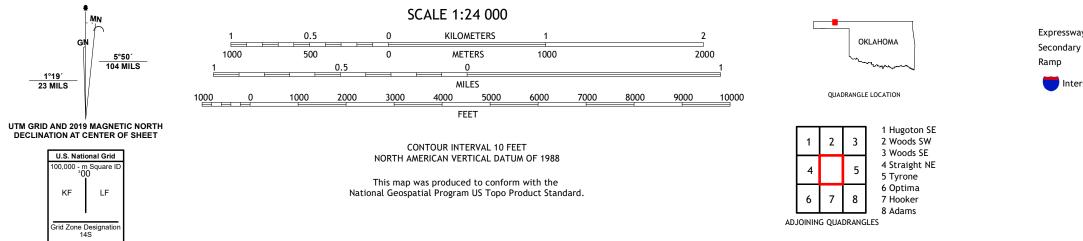


Produced by the United States Geological Survey North American Datum of 1983 (NAD83) World Geodetic System of 1984 (WGS84). Projection and 1 000-meter grid:Universal Transverse Mercator, Zone 145 This map is not a legal document. Boundaries may be generalized for this map scale. Private lands within government reservations may not be shown. Obtain permission before entering private lands.

 Public Land Survey System
 2021

 Wetlands
 FWS National Wetlands Inventory 1985 - 2005

1°19′ 23 MILS



ROAD CLASSIFICATION Expressway Local Connector ____ Local Road Secondary Hwy 🗕 _____ 4WD US Route State Route lnterstate Route

HOOKER NW, OK, KS

2022

