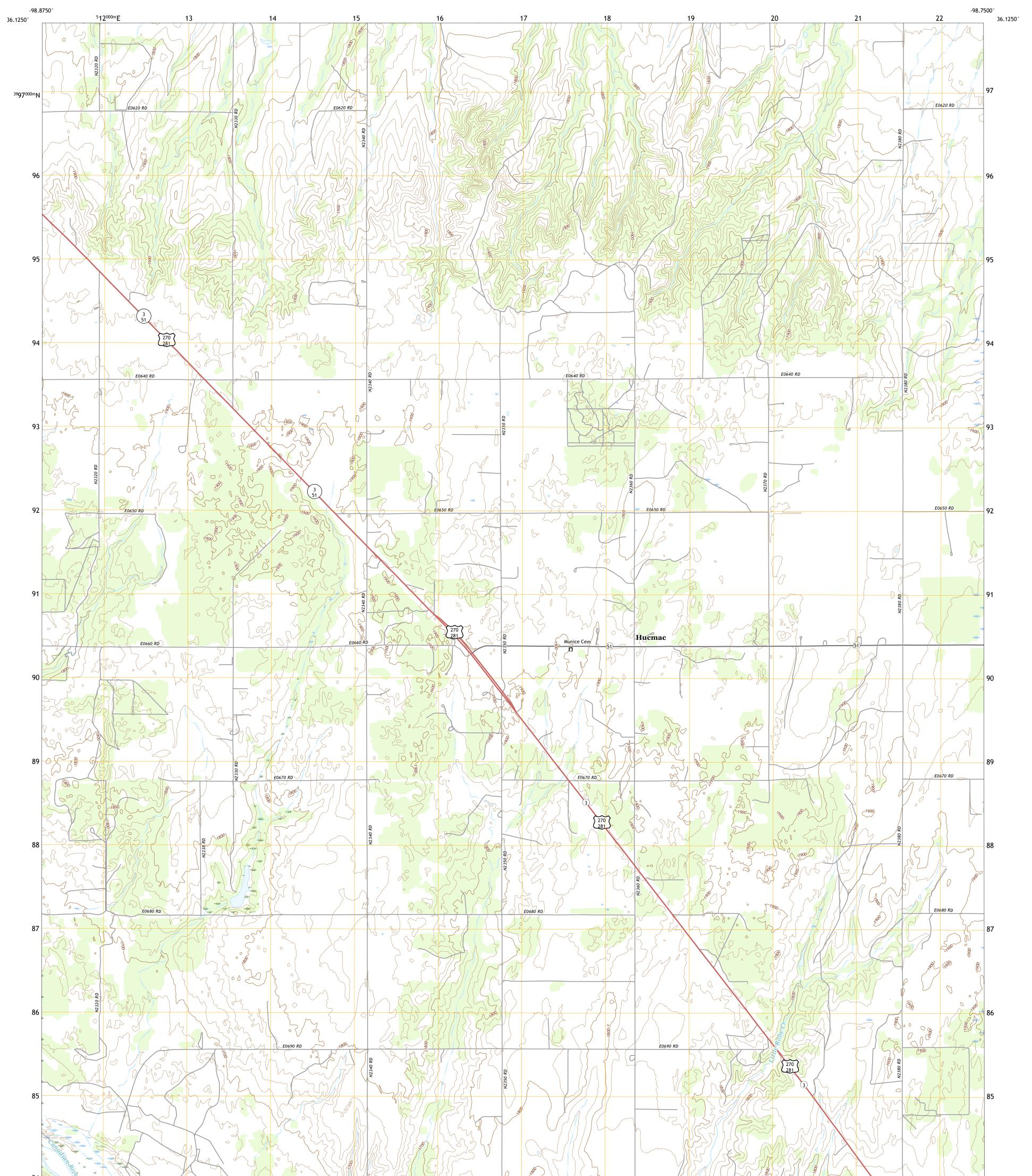



U.S. DEPARTMENT OF THE INTERIOR U.S. GEOLOGICAL SURVEY




HUCMAC QUADRANGLE OKLAHOMA - DEWEY COUNTY 7.5-MINUTE SERIES





Produced by the United States Geological Survey North American Datum of 1983 (NAD83) World Geodetic System of 1984 (WGS84). Projection and 1 000-meter grid:Universal Transverse Mercator, Zone 14S This map is not a legal document. Boundaries may be generalized for this map scale. Private lands within government reservations may not be shown. Obtain permission before entering private lands.

Imagery......NAIP, May 2017 - July 2017 Roads......GNIS, 1979 - 2018 Names......GNIS, 1979 - 2017 Hydrography......GNIS, 1979 - 2017 Hydrography......National Hydrography Dataset, 2003 - 2018 Contours.....National Elevation Dataset, 2018 Boundaries......Multiple sources; see metadata file 2016 - 2017 Public Land Survey System......BLM, 2018 Wetlands......BLM, 2001



ROAD CLASSIFICATION

Local Connector
Local Road
4WD
Coute
US Route
US Route
State Route