
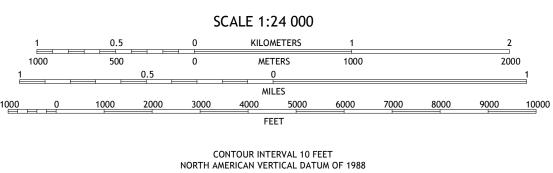


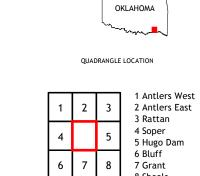
Produced by the United States Geological Survey



Grid Zone Designation



This map was produced to conform with the National Geospatial Program US Topo Product Standard, 2011. A metadata file associated with this product is draft version 0.6.18



ADJOINING QUADRANGLES

8 Shoals

Secondary Hwy

Interstate Route

Ramp

ROAD CLASSIFICATION

US Route

Local Connector ——

Local Road

4WD