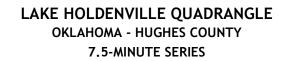
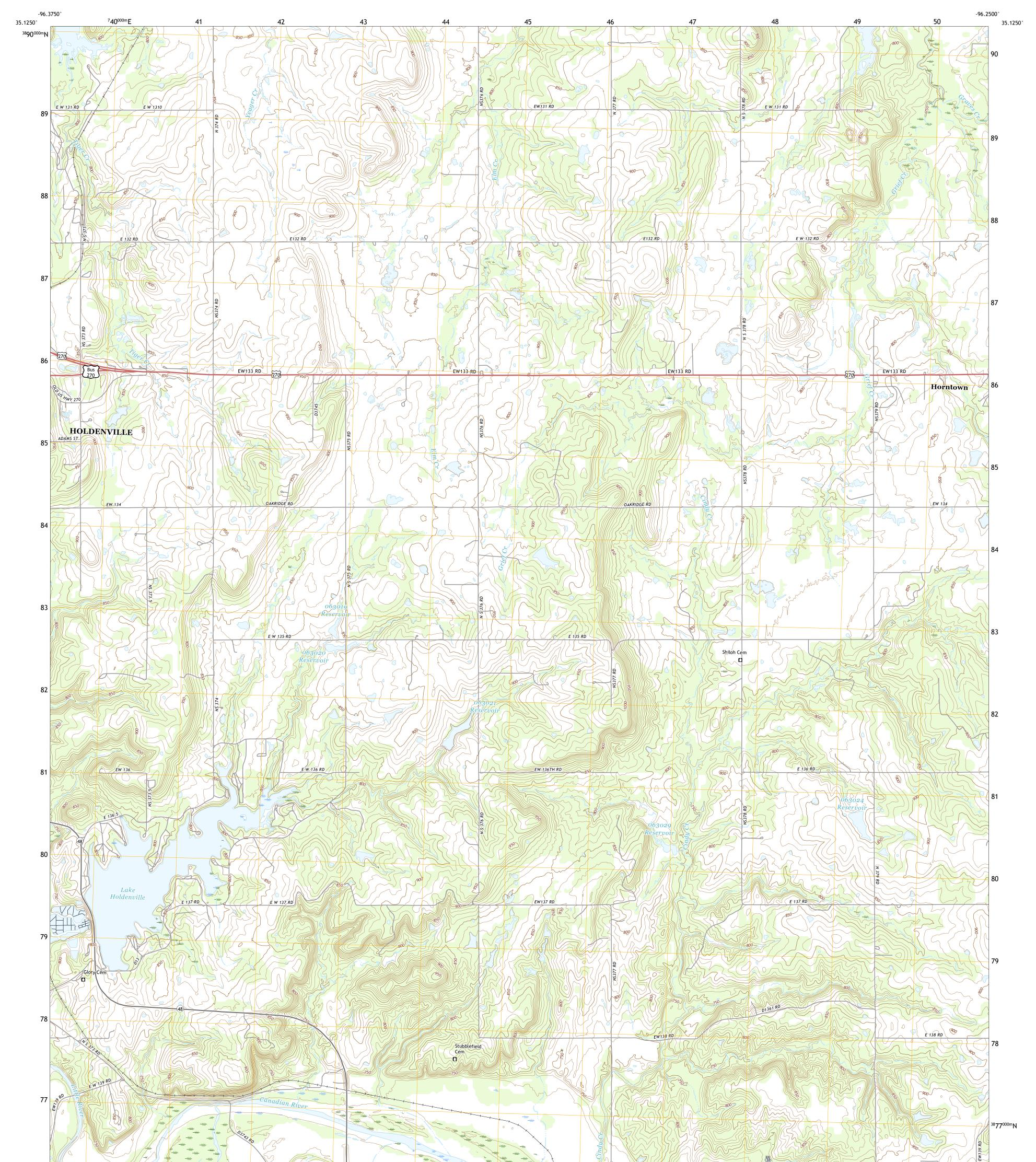


U.S. DEPARTMENT OF THE INTERIOR U.S. GEOLOGICAL SURVEY









Produced by the United States Geological Survey North American Datum of 1983 (NAD83) World Geodetic System of 1984 (WGS84). Projection and 1 000-meter grid:Universal Transverse Mercator, Zone 14S This map is not a legal document. Boundaries may be generalized for this map scale. Private lands within government reservations may not be shown. Obtain permission before entering private lands.

NAIP, September 2017 - November 2017U.S. Census Bureau, 2015 - 2018GNIS, 1979 - 2016National Hydrography Dataset, 2003 - 2018National Elevation Dataset, 2017 sources; see metadata file 2016 - 2017 tem......BLM, 2018 tional Wetlands Inventory 1980 - 1982 Imagery.... Roads..... Names.....

 National
 Hydrography
 Dataset,

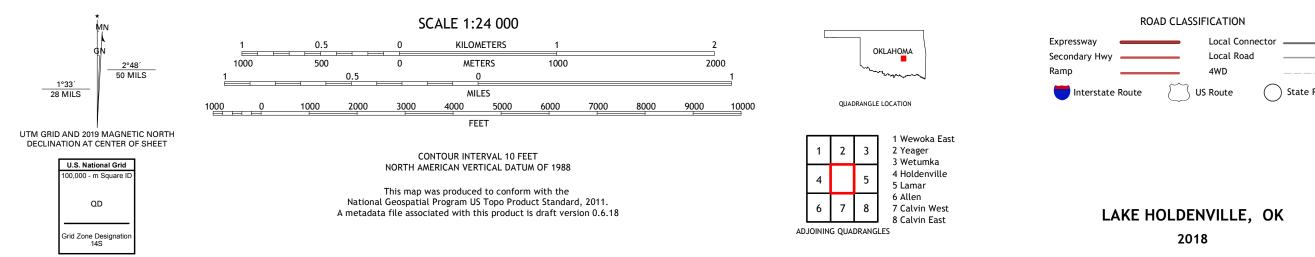
 Hydrography
 Dataset,
 2003

 Contours
 National
 Elevation
 Dataset,

 Boundaries
 Multiple
 sources;
 see
 metadata
 file
 2016

 Public
 Land
 Survey
 System
 BLM,

 Wetlands
 Inventory
 1980



NSN. 7643016388690

State Route