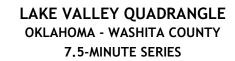
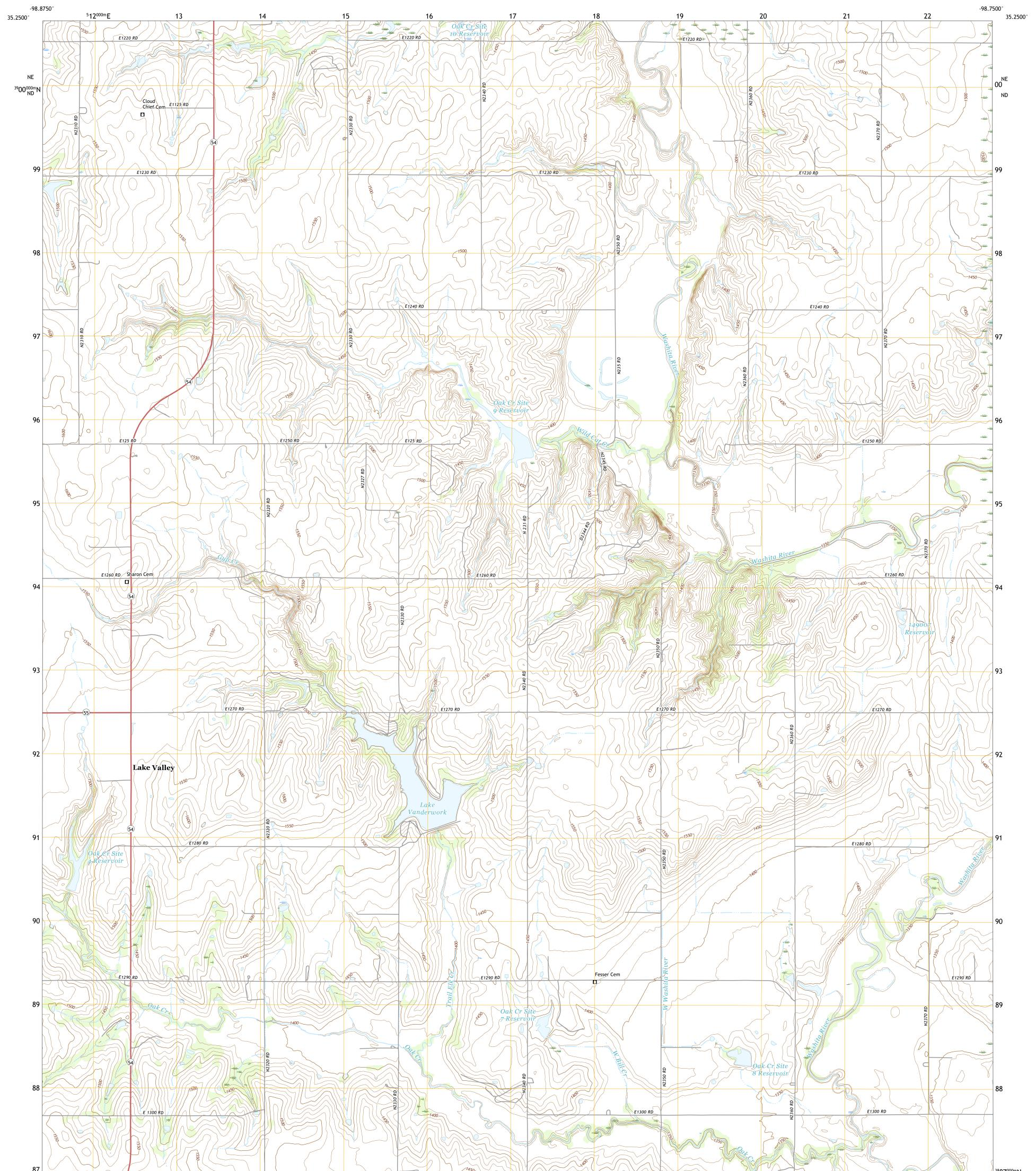


## U.S. DEPARTMENT OF THE INTERIOR U.S. GEOLOGICAL SURVEY










Produced by the United States Geological Survey North American Datum of 1983 (NAD83) World Geodetic System of 1984 (WGS84). Projection and 1 000-meter grid:Universal Transverse Mercator, Zone 14S This map is not a legal document. Boundaries may be generalized for this map scale. Private lands within government reservations may not be shown. Obtain permission before entering private lands.

Imagery......NAIP, May 2017 - July 2017 Roads......ONAIP, May 2017 - July 2017 Roads......ONIS, 1979 - 2016 Hydrography......GNIS, 1979 - 2016 Hydrography......Sational Hydrography Dataset, 2006 - 2018 Contours.....National Elevation Dataset, 2012 Boundaries.....Multiple sources; see metadata file 2016 - 2017 Public Land Survey System......BLM, 2018 Wetlands......BLM, 2011



FICATION Local Connector Local Road 4WD IS Route State Route