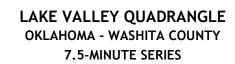
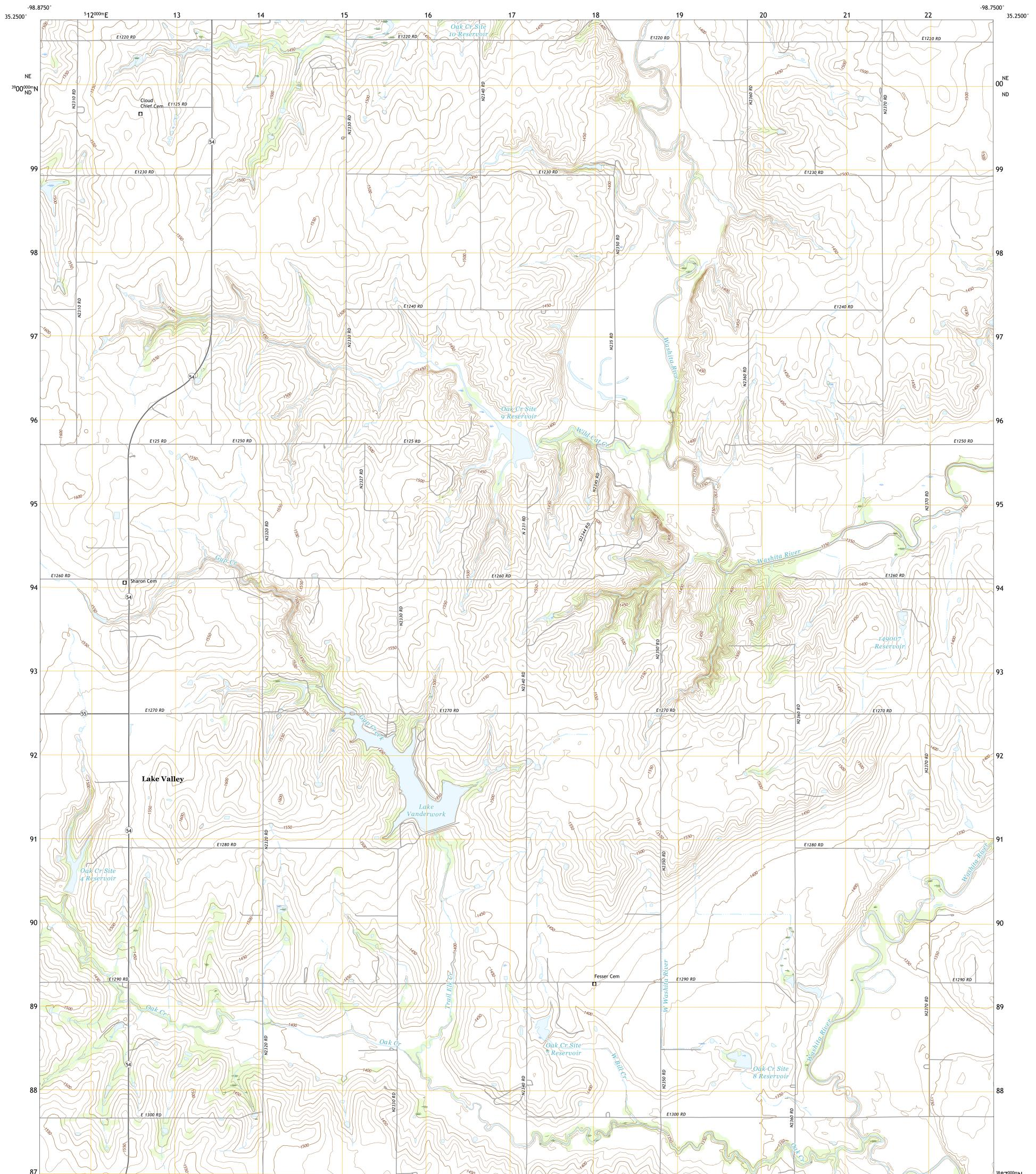


## U.S. DEPARTMENT OF THE INTERIOR U.S. GEOLOGICAL SURVEY









Produced by the United States Geological Survey North American Datum of 1983 (NAD83) World Geodetic System of 1984 (WGS84). Projection and 1 000-meter grid:Universal Transverse Mercator, Zone 14S This map is not a legal document. Boundaries may be generalized for this map scale. Private lands within government reservations may not be shown. Obtain permission before entering private lands.

Imagery..... Roads...... Names..... ......NAIP, May 2017 - July 2017 U.S. Census Bureau, 2015 ......GNIS, 1979 - 2009 

 Hydrography......ONS, 1979 - 2009

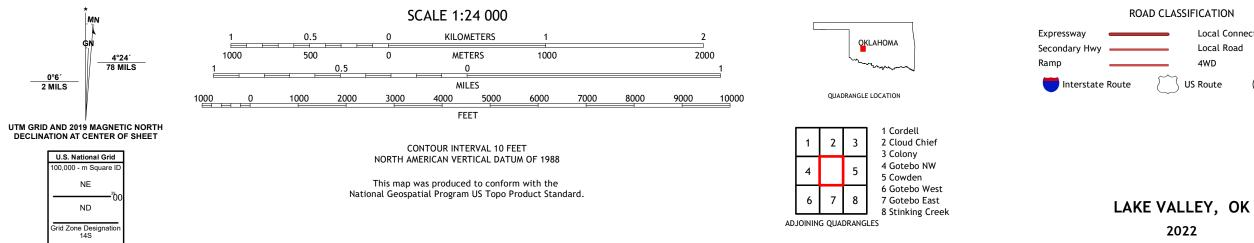
 Hydrography......National Hydrography Dataset, 2006 - 2018

 Contours.....National Elevation Dataset, 2012

 Boundaries......Multiple sources; see metadata file 2019 - 2021

 Public Land Survey System.......BLM, 2021

 Wetlands......FWS National Wetlands Inventory 1981 - 2001



ROAD CLASSIFICATION Local Connector 🗕 Local Road Secondary Hwy 🗕 \_\_\_\_\_ 4WD US Route State Route 🛑 Interstate Route

2022

