


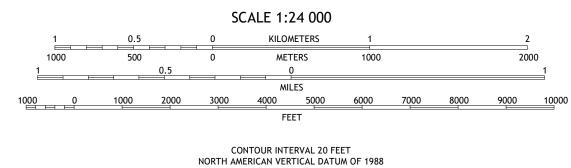


Produced by the United States Geological Survey

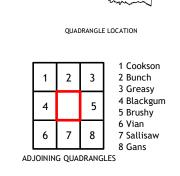


UV

Grid Zone Designation



This map was produced to conform with the National Geospatial Program US Topo Product Standard.



OKLAHOMA

ROAD CLASSIFICATION

US Route

Secondary Hwy -

Interstate Route

Ramp

Local Connector —

State Route

Local Road

4WD