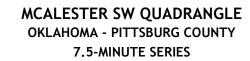
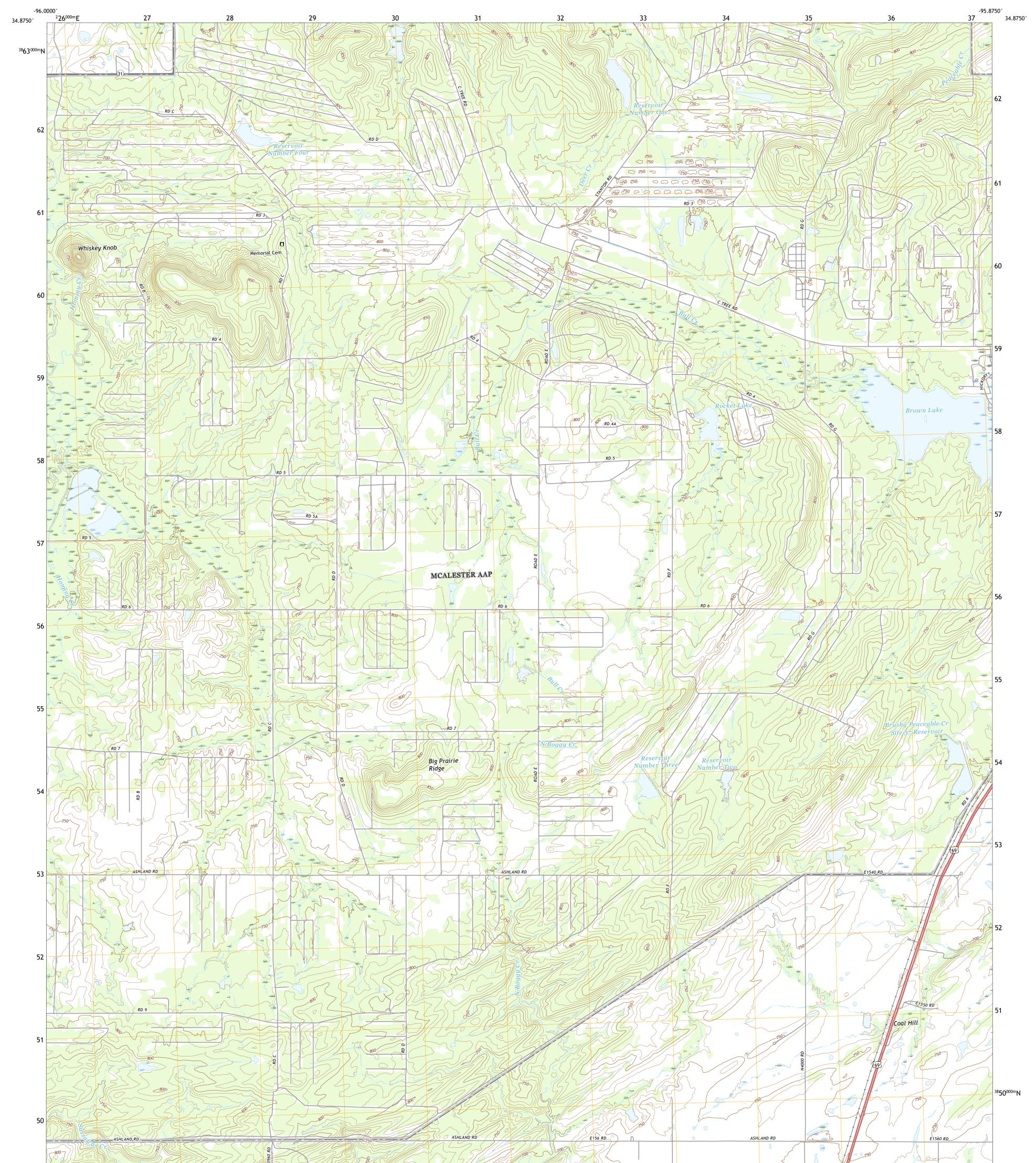


U.S. DEPARTMENT OF THE INTERIOR U.S. GEOLOGICAL SURVEY









Produced by the United States Geological Survey North American Datum of 1983 (NAD83) World Geodetic System of 1984 (WGS84). Projection and 1 000-meter grid:Universal Transverse Mercator, Zone 14S\15S This map is not a legal document. Boundaries may be generalized for this map scale. Private lands within government reservations may not be shown. Obtain permission before entering private lands.

Imagery.... Roads..... Names.....

 National
 Hydrography
 Dataset, 2005

 Hydrography
 Dataset, 2005

 Contours
 National
 Elevation


 Dataset,
 Boundaries
 Multiple

 Boundaries
 Multiple
 sources;
 see

 Public
 Land
 Survey
 System
 BLM,

 Wetlands
 FWS
 National
 Wetlands
 Inventory

1995



State Route