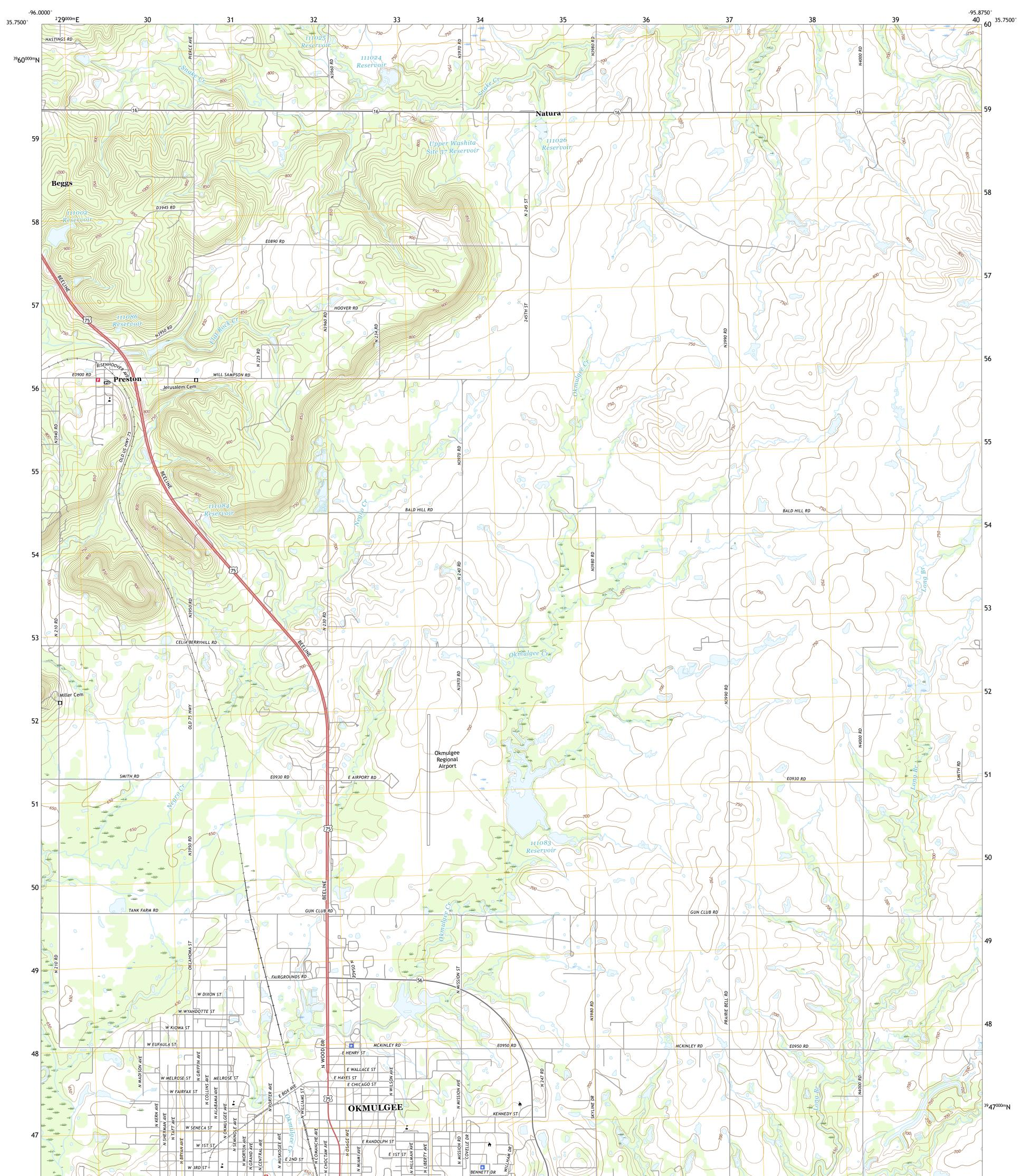
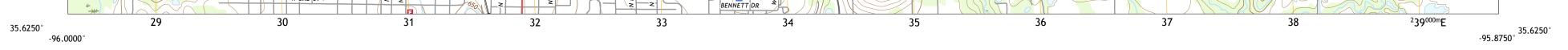


U.S. DEPARTMENT OF THE INTERIOR U.S. GEOLOGICAL SURVEY



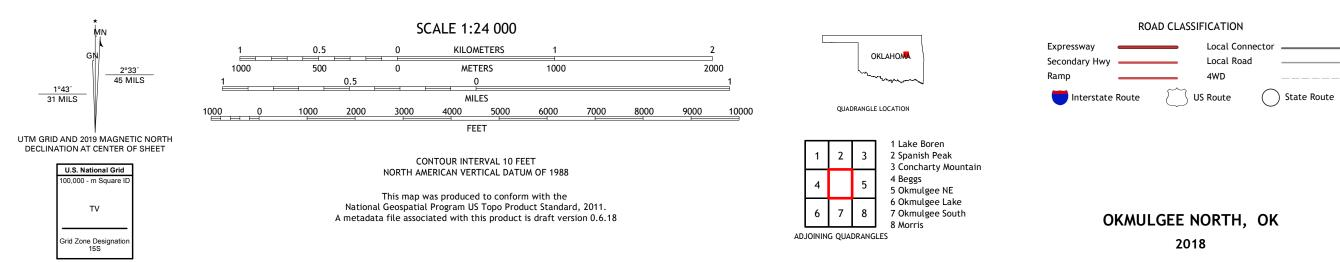
OKMULGEE NORTH QUADRANGLE OKLAHOMA - OKMULGEE COUNTY 7.5-MINUTE SERIES





Produced by the United States Geological Survey North American Datum of 1983 (NAD83) World Geodetic System of 1984 (WGS84). Projection and 1 000-meter grid:Universal Transverse Mercator, Zone 14S\15S This map is not a legal document. Boundaries may be generalized for this map scale. Private lands within government reservations may not be shown. Obtain permission before entering private lands.

Imagery......NAIP, September 2017 - November 2017Roads.....U.S.CensusNames......GNIS, 1979 - 2018Hydrography.....NationalHydrographyDataset, 2004 - 2018Contours.....NationalElevationBoundaries.....Multiplesources; seemetadatafile20162017PublicLandSurveySystem.......BLM, 2018Wetlands.....FWSNationalWetlandsInventory1980 -1981



NSN. 7 6 4 3 0 1 6 3 8 8 7 1 NGA REF NO. US GS X 2 4 K 3 3 0 4 1