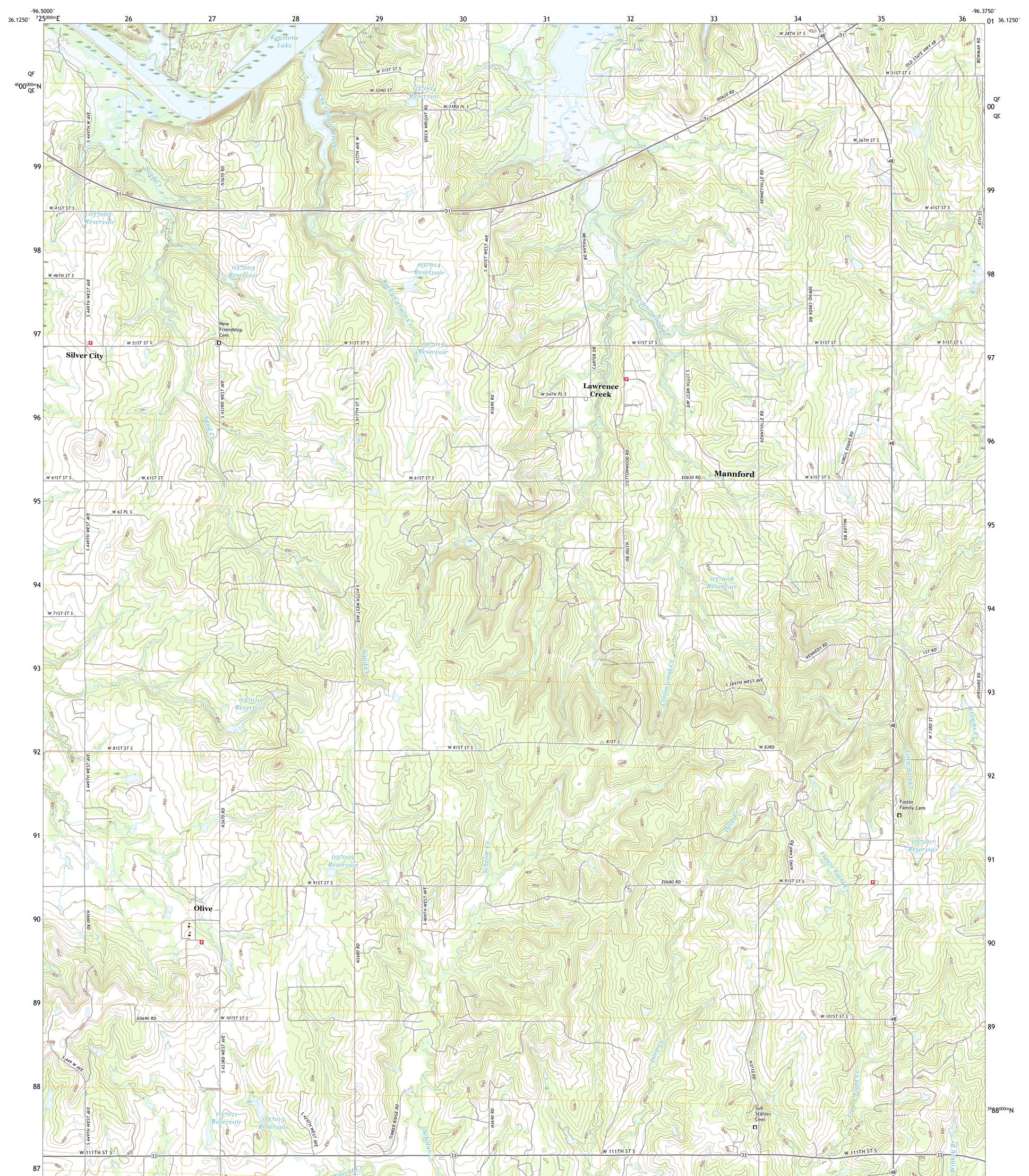
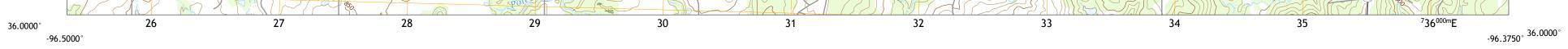


U.S. DEPARTMENT OF THE INTERIOR U.S. GEOLOGICAL SURVEY



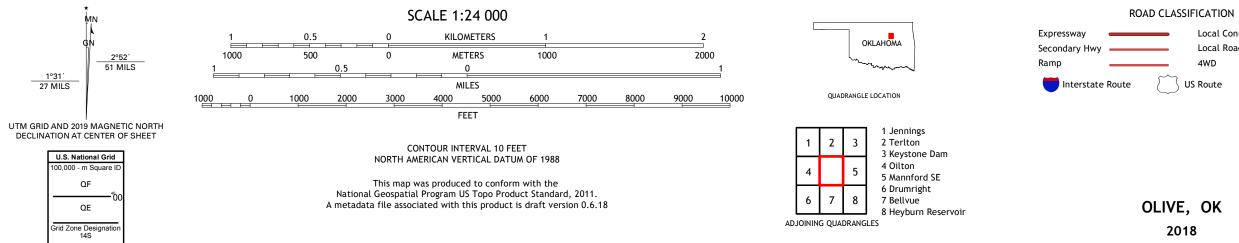
OLIVE QUADRANGLE OKLAHOMA - CREEK COUNTY 7.5-MINUTE SERIES





Produced by the United States Geological Survey North American Datum of 1983 (NAD83) World Geodetic System of 1984 (WGS84). Projection and 1 000-meter grid:Universal Transverse Mercator, Zone 14S This map is not a legal document. Boundaries may be generalized for this map scale. Private lands within government reservations may not be shown. Obtain permission before entering private lands.

Imagery.... Roads..... Names..... Hydrography......GNS, 1979 -Hydrography Dataset, 2004 -Contours.....National Elevation Dataset, Boundaries......Multiple sources; see metadata file 2016 -Public Land Survey System......BLM, Wetlands.....FWS National Wetlands Inventory 1980 -1981



Local Connector Local Road _ 4WD US Route State Route

OLIVE, OK

NSN. 764301638879 NGA REF NO. US GS X 24 K 3 3145