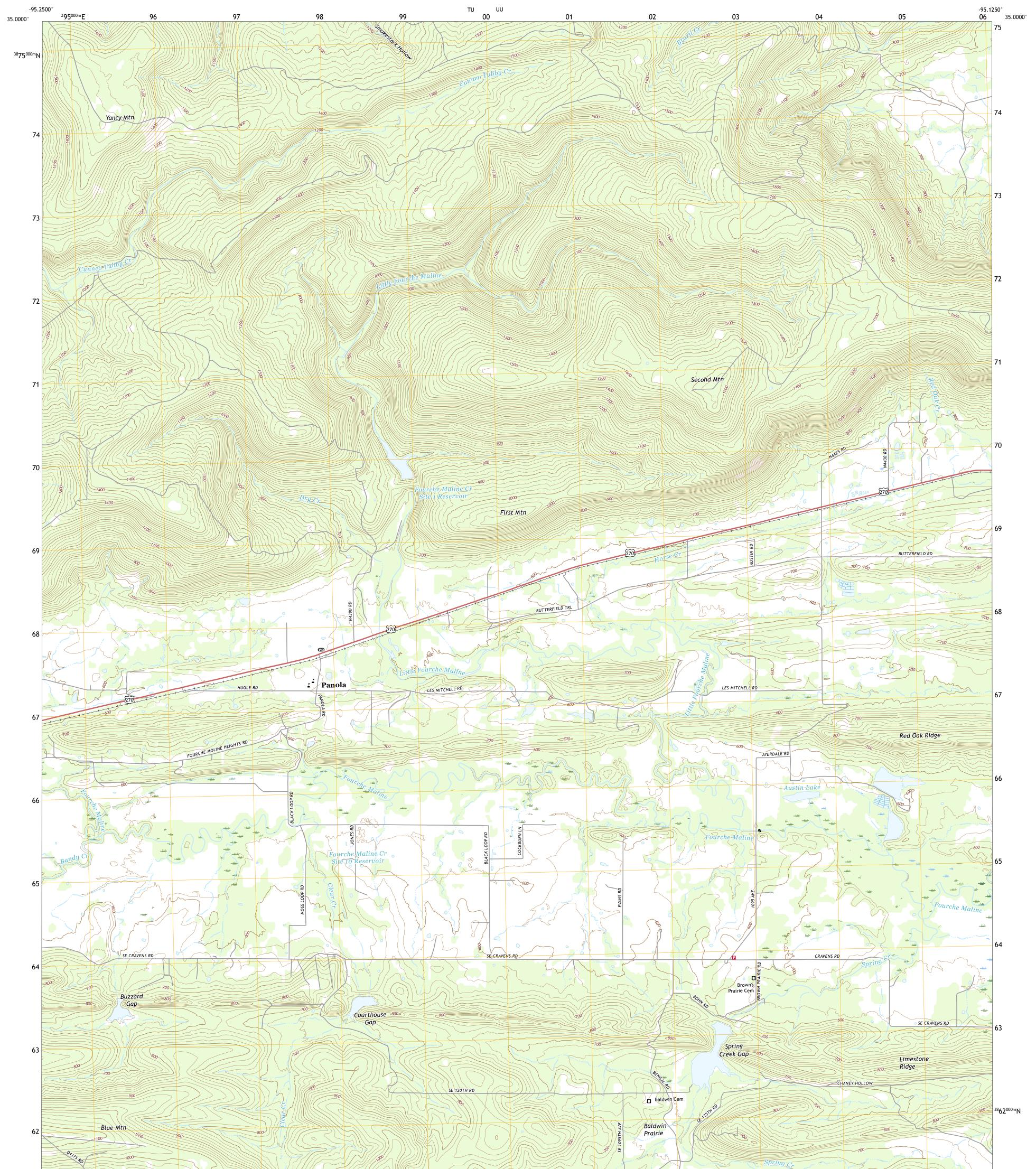
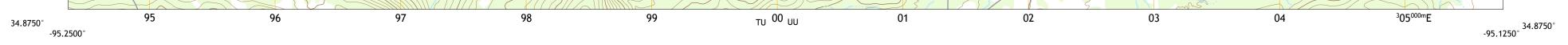


U.S. DEPARTMENT OF THE INTERIOR U.S. GEOLOGICAL SURVEY



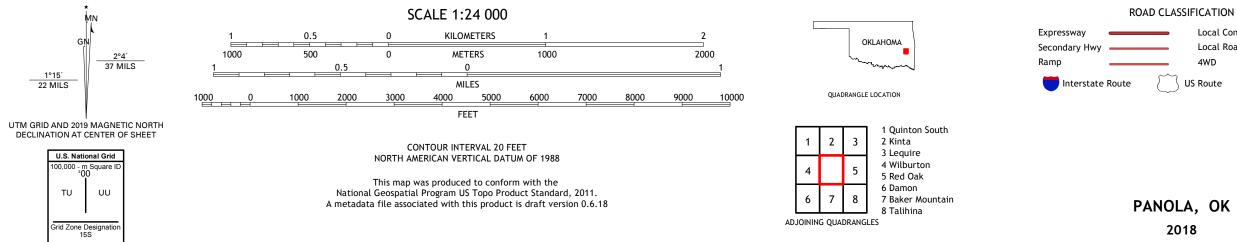
PANOLA QUADRANGLE OKLAHOMA - LATIMER COUNTY 7.5-MINUTE SERIES





Produced by the United States Geological Survey North American Datum of 1983 (NAD83) World Geodetic System of 1984 (WGS84). Projection and 1 000-meter grid:Universal Transverse Mercator, Zone 155 This map is not a legal document. Boundaries may be generalized for this map scale. Private lands within government reservations may not be shown. Obtain permission before entering private lands.

Imagery.... Roads..... Names..... 1981



ROAD CLASSIFICATION Local Connector _____ Local Road 4WD US Route State Route

NSN. 764301638895 NGA REF NO. US GS X 24 K 34 0 9 7