

Razor

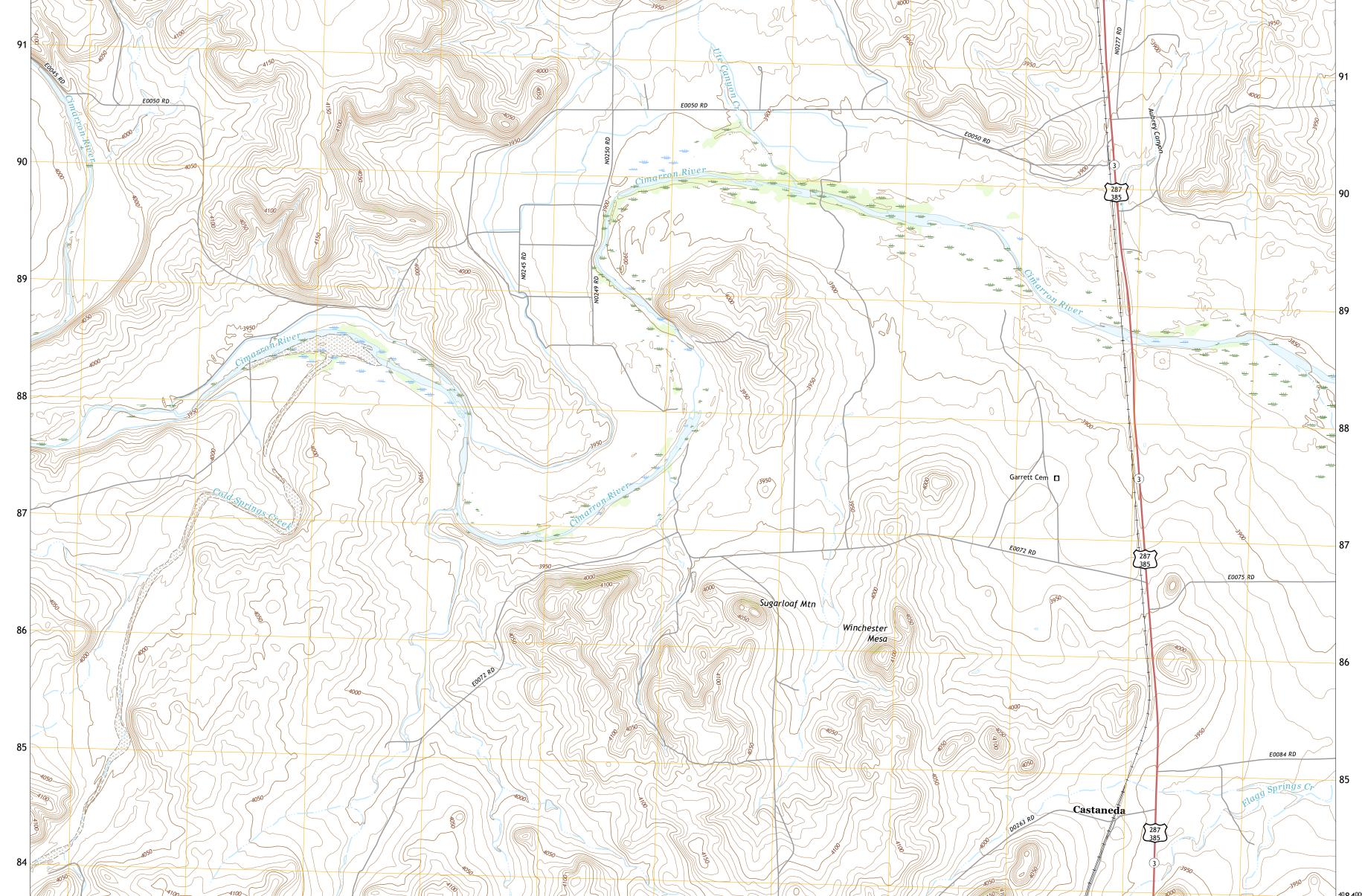
4050

Blade Mesa

Ca

0

Ц



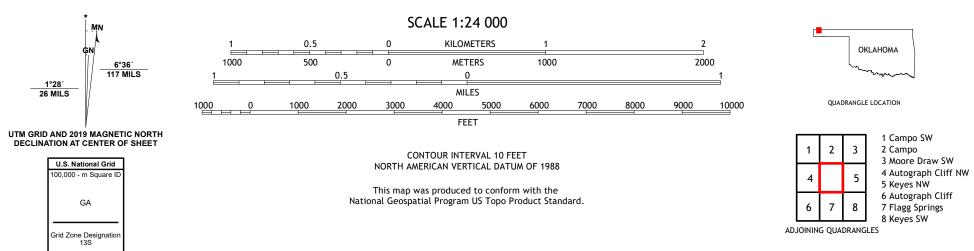


Produced by the United States Geological Survey North American Datum of 1983 (NAD83) World Geodetic System of 1984 (WGS84). Projection and 1 000-meter grid:Universal Transverse Mercator, Zone 13S This map is not a legal document. Boundaries may be generalized for this map scale. Private lands within government reservations may not be shown. Obtain permission before entering private lands.

93

92

Imagery......NAIP, May 2017 - October 2017 Roads......U.S. Census Bureau, 2015 - 2018 Roads within US Forest Service Lands........FSTopo Data with limited Forest Service updates, 2013 Names.......GNIS, 1979 - 2018 Hydrography......Rational Hydrography Dataset, 2005 - 2018 Contours......Multiple sources; see metadata file 2017 - 2021 Public Land Survey System......BLM, 2021 - 2021 Wetlands.......FWS National Wetlands Inventory 2003 - 2005

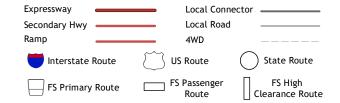


ROAD CLASSIFICATION

93

92

-4000-



Check with local Forest Service unit for current travel conditions and restrictions.

RAZOR BLADE MESA, OK, CO