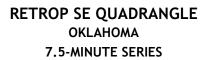
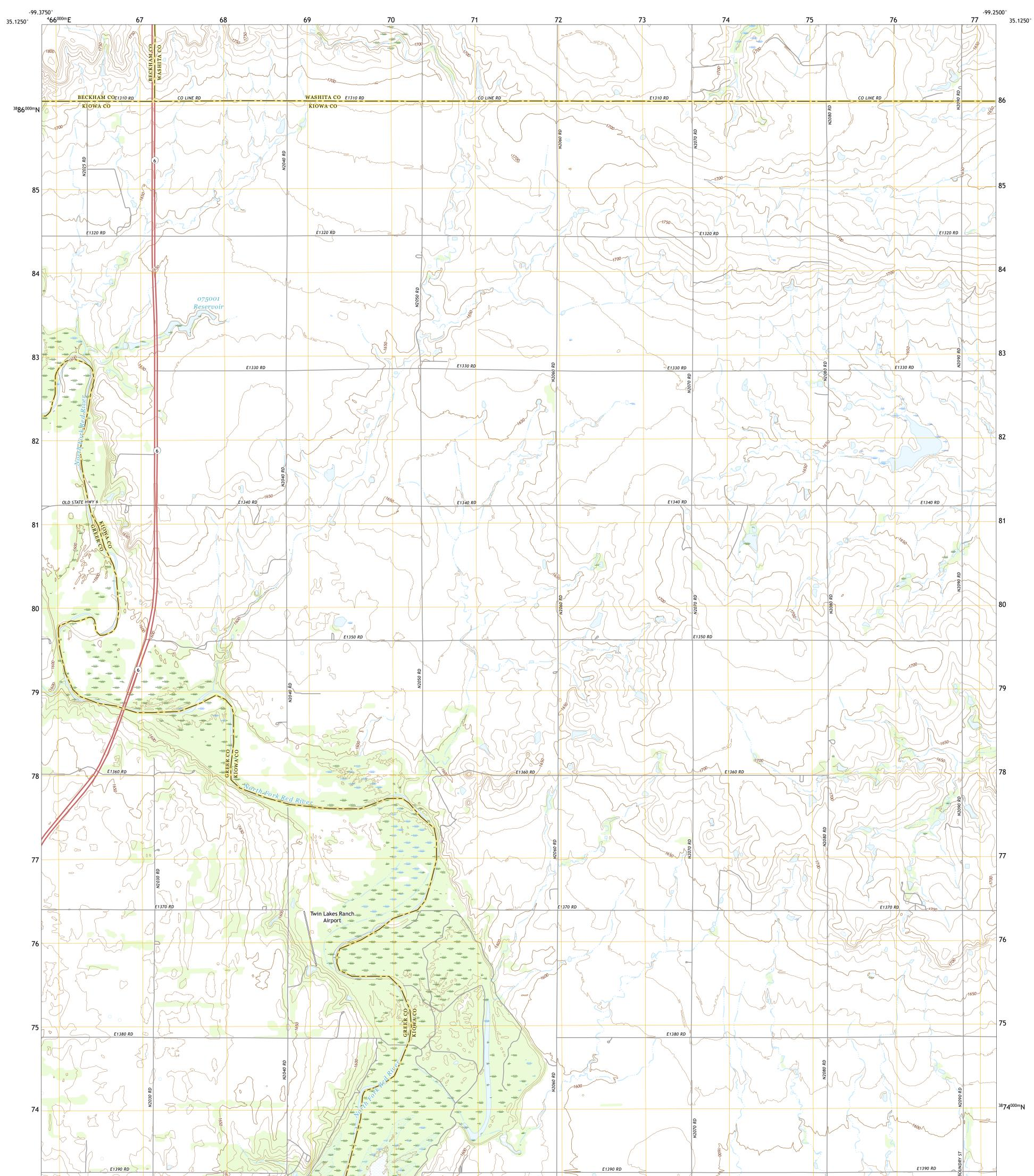


U.S. DEPARTMENT OF THE INTERIOR U.S. GEOLOGICAL SURVEY





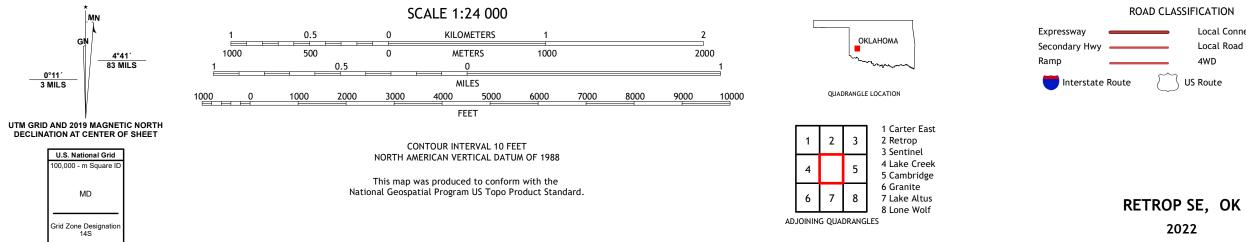


N



Produced by the United States Geological Survey North American Datum of 1983 (NAD83) World Geodetic System of 1984 (WGS84). Projection and 1 000-meter grid:Universal Transverse Mercator, Zone 145 This map is not a legal document. Boundaries may be generalized for this map scale. Private lands within government reservations may not be shown. Obtain permission before entering private lands.

Imagery......NAIP, May 2017 - July 2017 Roads......ORIS, 1997 - 2009 Hydrography......National Hydrography Dataset, 2018 Contours.....National Elevation Dataset, 2018 Boundaries.....Multiple sources; see metadata file 2019 - 2021 Public Land Survey System......BLM, 2021 Wetlands.....BLM, 2021



ROAD CLASSIFICATION Local Connector Local Road _____ 4WD US Route State Route

