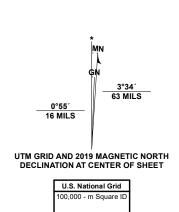


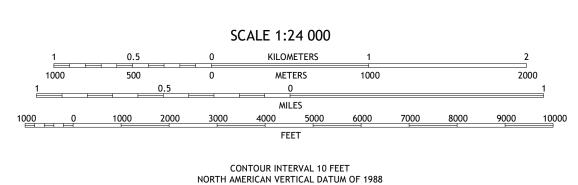
37

35.5000°

-97.5000°

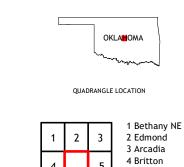


Grid Zone Designati 14S



This map was produced to conform with the

National Geospatial Program US Topo Product Standard.



ADJOINING QUADRANGLES

5 Jones

6 Oklahoma City

7 Midwest City

8 Choctaw



647000mE

-97.3750° 35.5000°