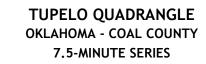
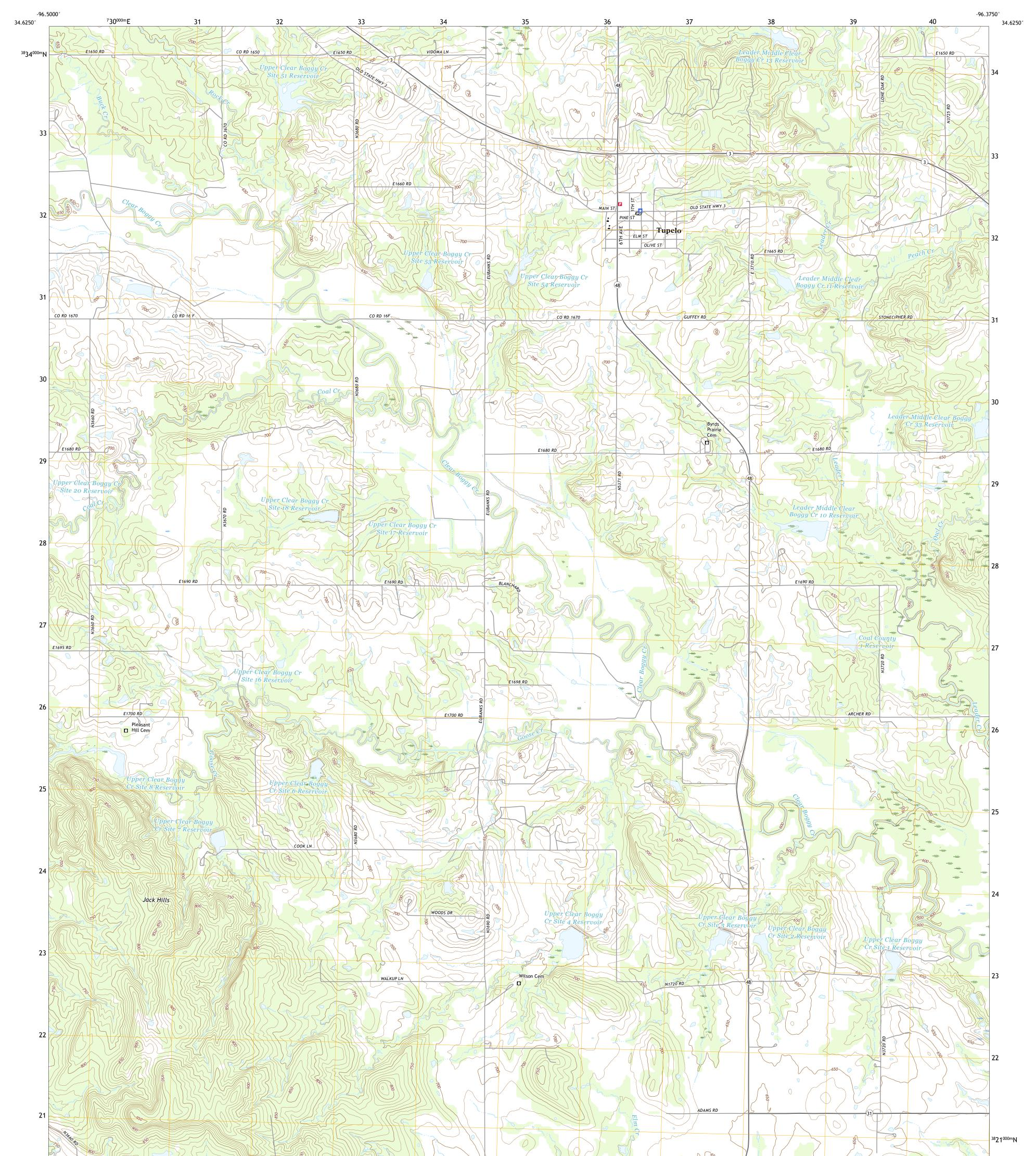


U.S. DEPARTMENT OF THE INTERIOR U.S. GEOLOGICAL SURVEY










Produced by the United States Geological Survey North American Datum of 1983 (NAD83) World Geodetic System of 1984 (WGS84). Projection and 1 000-meter grid:Universal Transverse Mercator, Zone 14S This map is not a legal document. Boundaries may be generalized for this map scale. Private lands within government reservations may not be shown. Obtain permission before entering private lands.

......NAIP, September 2017 - November 2017 U.S. Census Bureau, 2015 - 2018GNIS, 1979 - 2018 lational Hydrography Dataset, 2006 - 2018National Elevation Dataset, 2012 - 2017 res; see metadata file 2016 - 2017BLM, 2018BLM, 2018 Imagery... Roads..... Names..... National Hydrography Dataset, 2006 -.....National Elevation Dataset, 2012 -.....Multiple sources; see metadata file 2016 -Survey System......BLM, Hydrography..... Contours...... Boundaries..... Public Land Survey System..... Wetlands......FWS Nation National Wetlands 1982 Wetlands..... Inventory



NSN. 7 6 4 3 0 1 6 3 8 9 1 4 7 NGA REF NO. US GS X 2 4 K 4 5 9 4 1

State Route