
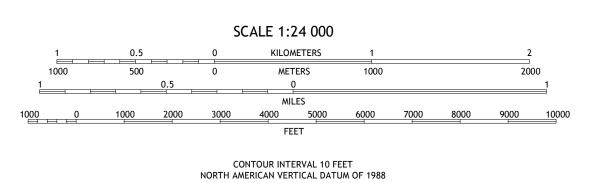


35.0000°

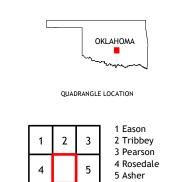


PD

Grid Zone Designatio 14S



This map was produced to conform with the National Geospatial Program US Topo Product Standard, 2011. A metadata file associated with this product is draft version 0.6.18



ADJOINING QUADRANGLES

6 Byars SW 7 Byars

8 Stratford

